### National Register of Historic Places Inventory—Nomination Form

For NPS use only received

date entered

Page 1

**Continuation sheet** 

Item number 1

### PROPERTIES TO BE NOMINATED: LISTED BY ADDRESS

Address Historic Name	Site No.	Photo No.
607 W. Baylor, G. G. Dunkerly House	258	1
206 W. Belknap, Barrington House	227	2
/08 E. Brown	394	3
509 W. Brown	412	4
510 W. Brown, Story House	373	5
401 N. Clay, Novy House	723	6
404 E. Crockett	445	7
508 N. Dallas	995	8
601 N. Dallas, I. R. Allen House	161	9
709 N. Dallas, Barkley House	947	10
806 S. Dallas	1013	10
106 E. Denton	164	12
400 W. Denton, Moore House	157	13
510 W. Denton	155	14
606 W. Denton, Matthews-Templeton House	153	14
616 W. Denton, E. T. Boren House	155	16
121 E. Ennis, City Mills	357	17
802 E. Ennis	338	18
500 W. Ennis, Raphael House	316	19
201 N. Gaines	761	20
208 N. Gaines, Sharp House	781	20
501 N. Gaines, Old Ennis High School	759	22
/OI N. Gaines, Meredith House	754	23
800 blk S. Kaufman, Ennis Cotton Oil Company	1166	24
504 W. Knox, Jolesch House	274	25
111 E. Lampasas, Ennis Cotton Compress	622	26
722 W. Madison	649	27
500 N. Main E.	1106	28
1311 N. Main W., Southern Pacific Shop Building	1019	29/30
oor 5. Harri w., Farrar House	1065	31
801 S. Main W.	1068	32
501 N. McKinney, Ransom House	905	33
1007 N. McKinney, Morton House	889	34
908 S. Mulberry	1269	35
209 N. Preston, Telfair House	808	36
403 N. Preston, Fain House	806	37
501 N. Preston	805	38
605 N. Preston, E. K. Atwood House	804	39
704 N. Preston, Neal House	830	40 \
807 N. Preston, Campbell House	797	41

### National Register of Historic Places Inventory—Nomination Form

For NPS use only received

date entered

ntinuation sheet	Item number 1	Page 2
810 N. Preston	82	7 42
307 N. Sherman, Matthews-Atwood House 402 W. Tyler, McCanless-Williams House	85 e 11	- 15
Ennis Commercial Historic District		45–56

### National Register of Historic Places Inventory—Nomination Form

F

**Continuation sheet** 

Item number

1

### PROPERTIES TO BE NOMINATED: LISTED BY SITE NO.

Address Historic Name	Site No.
402 W. Tyler, McCanless-Williams House	117
616 W. Denton, E. T. Boren House	151
606 W. Denton, Matthews-Templeton House	153
510 W. Denton	155
400 W. Denton, Moore House	157
601 N. Dallas, I. R. Allen House	161
106 E. Denton	164
206 W. Belknap, Barrington House	227
607 W. Baylor, G. G. Dunkerly House	258
504 W. Knox, Jolesch House	274
500 W. Ennis, Raphael House	316
802 E. Ennis	338
121 E. Ennis, City Mills	357
510 W. Brown, Story House	373
708 E. Brown	394
509 W. Brown	412
404 E. Crockett	445
111 E. Lampasas, Ennis Cotton Compress	622
722 W. Madison	649
401 N. Clay, Novy House	723
701 N. Gaines, Meredith House	754
501 N. Gaines, Old Ennis High School	759
201 N. Gaines	761
208 N. Gaines, Sharp House	781
807 N. Preston, Campbell House	797
605 N. Preston, E. K. Atwood House	804
501 N. Preston	805
403 N. Preston, Fain House	806
209 N. Preston, Telfair House	808
810 N. Preston	827
704 N. Preston, Neal House	830
307 N. Sherman, Matthews-Atwood House	854
1007 N. McKinney, Morton House	889
501 N. McKinney, Ransom House	905
709 N. Dallas, Barkley House	947
508 N. Dallas	995
806 S. Dallas	1013
1311 N. Main W., Southern Pacific Shop Building	1019

OMB NO. 1024-0018 Expires 10-31-87

ADD - Torinte-

For NPS use only received date entered Page 3

### National Register of Historic Places Inventory—Nomination Form

Continuation sheet	Item number $1$	Page 4
601 S. Main W., Farrar House	100	55
801 S. Main W.	100	58
500 N. Main E. 800 blk S. Kaufman, Ennis Cotton C	110 Dil Company 116	
908 S. Mulberry	120	

Ennis Commercial Historic District

4-7

For NPS use only received date entered

### 7. Description

Condition excellentdeterio goodruins fairunexpo X see individual site	altered	moved date	<u>X</u> see individual si	te forms
---	---------	------------	----------------------------	----------

Describe the present and original (if known) physical appearance

### PHYSICAL DESCRIPTION

Ennis is positioned thirty-five miles southeast of Dallas in east Ellis County's rich Blackland Prairie region. Although the city has maintained its position as a regional agricultural center since its incorporation in 1873, it is the city's important ties to the railroad industry that produced its physical appearance and periods of greatest prosperity and growth. The rigid grid of streets extended north and south, producing an elongated plan that flanks the wide rail right-of-way, a developmental pattern altered only since the mid 1950s. Ennis' primary business center took shape on the narrow lots and long blocks closest to the tracks in the town's center. Residential neighborhoods spread in a symmetrical fashion, but especially to the north. Although much of the city's historic fabric has been obscured by a combination of fires, demolition, and unsympathetic alterations, a concentration of commercial and public buildings constructed in the western half of the business district remains intact. This area has been identified as the Ennis Commercial Historic District. Domestic structures built between 1890 and 1920 comprise the majority of nominated properties and they are found in greatest number in the northwest section of the city. The work of Hix McCanless, noted local designer, is well represented in the nominated properties. This multipleresource nomination identifies and describes the remaining historic resources and provides a physical and historical context for the extant structures. Two types of sites are distinguished in the nomination text. Those sites identified as "N. R. Sites" denote properties included in this nomination. Sites identified as "Survey Sites" were documented, but because of alterations, or lack of architectural or historical importance, were not eligible for inclusion in the nomination.

#### \_\_\_\_\_\_

Ennis is located on the Blackland Prairie, an area known for its rich agricultural lands. Once a vast tract of native grassland, the fertile soil surrounding the city has long produced cash crops important to the local economy. As in the pre-Anglo settlement periods, creeks and draws contain stands of oaks, elm, pecan, bois d'arc and ash trees along; they experience a seasonal water flow. Only minor tributaries are located in the Ennis vicinity and drain into named creeks. Waxahachie Creek is dammed two miles southwest of the city, forming Bardwell Lake. Old Lake and Lake Clark are found in the the northeed if the city, both built by the railroad. Runoff in east Ennis trious branches of Village Creek, to the east, until it the frinity River south of Ellis County.

### National Register of Historic Places Inventory—Nomination Form

For NPS use only received date entered

Continuation sheet

Item number 7

Page 1

Founded twenty-one years after the organization of Ellis County, Ennis is located fifteen miles southeast of Waxahachie, the county seat. Incorporated in 1873, a few years after the railhead reached the area, the city is in many respects a creation of the Houston and Texas Central Railroad. Railroad trustees purchased land for the townsite in 1872, and in that same year hired the civil engineer Theo Kosse to plot the townsite. Kosse provided a grid plan that abutted the linear arrangement of the tracks. Long and narrow lots, intended for commercial use, were established in the center of town on either side of the tracks. The commercial center was surrounded by blocks on which residential development was to occur. These blocks were divided into ten 50-ft. by 115-ft. lots or larger 2-1/2-acre tracks. Within a few years businesses drawn by the arrival of the railroad were concentrated in an area east of the lines and north of Ennis Avenue. Early commercial buildings were likely of frame construction, although evidence of their material and form was lost in an 1875 fire that destroyed much of the original town site. Subsequent major commercial development centered in the area west of the rail lines. Construction of domestic buildings ran parallel to the tracks, both on the east and west.

Few dwellings remain to document the city's initial appearance. Settlers brought well-formed architectural traditions, which because of the availablility of materials and economy of construction, were realized in frame structures. Typically the first domestic structures were either single-or tworoom plans, some likely built with an integral ell. The two-room dwelling (N. R. Site No. 649) at 722 W. Madison and the Farrar House (N. R. Site No. 1065), an I house at 601 S. Main W., exemplify early building forms. Substantial numbers of Czech immigrants settled in the area in the decade following the Civil War, but any traditional dwellings that they may have constructed no longer stand.

For the two decades after its founding Ennis grew at a moderate and steady pace, its growth largely linked to the rail industry. By the early 1880s travelers to the city were accommodated in one of several hotels, none of them extant, that were built east of the tracks. The <u>Ellis County Yearbook</u> for 1881 recorded that some seventy-five businesses, six private schools, two flour mills, and three gins were operating throughout the city. Private banking houses provided financial services before Joseph Baldridge established the Ennis National Bank in 1883, and the two-story brick structure (N. R. Site No. 324) still stands at 110 W. Ennis Ave. The building has been through at least two remodeling campaigns, in 1896 and 1905, and has functioned as a clothing store, legal office, restaurant and retail space since the bank removed its facilities to another building in 1917.

### National Register of Historic Places Inventory—Nomination Form

For NPS use only

Expires

OMB NO. 1024-0018

10-31-87

received date entered

**Continuation sheet** 

Item number 7

Page 2

The decision by the Houston & Texas Central to move its divisional headquarters and roundhouse to Ennis in 1891 provided real impetus for development, and most remaining architectural fabric dates from the thirty-year period that followed. The division yard and a large brick shop building (N. R. Site No. 1019) remain in use. Approximately ten years ago the roundhouse was demolished, but its machinery is intact and functioning. In order to attract the facilities to Ennis, and furnish water to both the city and rail facilities, the city agreed to construct a lake, just north of the townsite, eventually known as Old Lake (Survey Site No. 785) to distinguish it from the 1896 New Lake (Survey Site No. 1285). James A. Mulkey was among those who profited from the expanding economy and population increase when he opened Mulkey's Highland Addition on the town's southeast side in 1897 and Mulkey's Westside Addition in 1900. The Aldridge Addition (1875) and the W. A. Mulkey Addition (1876) preceeded Mulkey's interests by more than twenty years. Land brokers reacted quickly to the railroad's announced move, creating the Edwards Addition (1891) and the Tharp Addition (1894) to the east of the newly constructed roundhouse, and the Tower Hill Addition (1892) to the west of the complex. S. M. Smith platted his thirty-seven block subdivision to the east of the rail tracks in 1891. Other early development centered on the city's east side included the Anderson Addition (1894) and the A. H. Rowe Addition (1898).

Fires in 1875 and 1907 and unsympathetic remodelings have weakened the architectural integrity of the commercial district, but the original grid plan, a number of surviving late nineteenth- and early twentieth-century buildings, and the strong orientation to the train tracks remain to document the city's features during its most significant period of growth. By the turn of the century the city's business community thrived, with some sixty-five to seventy concerns in operation. Period photographs captured the sight of an attractive city with a densely built, largely brick commercial district.

The several railroad officials who took residence in the city were joined by increasing numbers of the professional class who prospered in the wake of city development. The numbers and types of services multiplied as businessmen opened furniture, jewelry and feed stores, banks and groceries in the railroad community. They were joined by restaurateurs, physicians, insurance salesmen, and undertakers who advertised in the city paper and opened their businesses along the city's main thoroughfares. Shoppers traveled from outlying communities on the interurban lines. The Matthews brothers, Pearl and Will, expanded their McKinney, Texas business interest when Pearl opened the Ennis branch of the Matthew Brothers Department Store in the first years of the twentieth century. Pearl originally operated from 105 W. Ennis Ave., but in 1905, he moved to a recently completed two-story brick structure (N. R. Site No. 351) built for John Rowe and designed by Hix McCanless.

# United States Department of the Interior<br/>National Park Service For NPS use only National Register of Historic Places<br/>Inventory—Nomination Form received<br/>date entered Continuation sheet Item number 7 Page 3

Early worshipers met in private homes and commercial space proffered by merchants, but major denominations soon took advantage of the land donated by the railroad or purchased parcels on which to construct their churches. The Methodist Episcopal Church South, First Baptist Church, St. John's Catholic Church, Tabernacle Baptist Church, and Christian Church all exhibited a Gothic influence, with spires capping the entry tower or paired towers that flanked the main elevation. None of these structures survive.

The Ennis school system was organized in 1882 and erected frame public schools in each of the city's four wards. Known as the College, the Third Ward school was the largest of the facilities. This two-story school was covered by a hipped roof, while a bell tower indicated the entry bay. The Ennis Junior High School building (N. R. Site No. 758) in the 500 block of N. Gaines now occupies the site of the Third Ward school; none of the city's nineteenthcentury educational buildings stand. Young black students attended class in the Fourth Ward school, which had been replaced on an adjacent site by 1927 with the brick Ennis Colored School (Survey Site No. 1283). This structure now is occupied by the offices of the Ennis Independent School District. Originally constructed as the city's high school in 1916, the junior high school is a brick, two-story structure raised on a high basement, handsomely rendered in the Jacobethan Revival style by the regionally prominent firm of Sanguinet and Staats.

The railroad continued to demonstrate its commitment to the city by financing the construction of a hospital (razed) between 1901 and 1907, and by funding a joint venture with the city to open the Y.M.C.A. Building (razed) in 1901. Housing a library/reading room, bowling alleys, game rooms, and an auditorium - and known as the Railroad Y.M.C.A. - it was for many years the social and cultural center of Ennis. The structure later provided office space for the Southern Pacific Railroad, which absorbed the Houston & Texas Central.

Concurrent to the expansion of rail services, local cotton production was increasing, placing Ennis at the center of a large cotton-growing area. By the turn of the century at least two cotton compresses were in operation, nearby gins processed the thousands of locally produced bales, and city grocers augmented their incomes by acting as cotton brokers. The 1885 Ennis Cotton Compress (N. R. Site No. 622) still stands in the 100 block of E. Lampasas, as does the large brick and metal Ennis Cotton Oil Company (N. R. Site No. 1166) complex which was in operation by 1896.

The L-plan in its one- and two-story versions and modified forms is the state's most common late nineteenth- and early twentieth-century vernacular plan type, and the form found extensive expression in Ennis. Well-executed

### National Register of Historic Places Inventory—Nomination Form

For NPS use only received date entered

Expires

OMB NO. 1024-0018

10-31-87

Continuation sheet	Item number 7	Page 4

and intact L-plan houses are located at 806 S. Dallas (N. R. Site No. 1013), 106 E. Denton (N. R. Site No. 164), and 510 W. Brown (N. R. Site No. 373). The house (N. R. Site No. 412) at 509 W. Brown St. is a later example that illustrates the integration of the modified L-plan form and bungalow details.

In the late nineteenth century, domestic architecture was subject to changing stylistic preferences, spacial needs and, social organization. The effects on vernacular structures are evident as L-plan houses permuted into modified L-plans, U- and T-plan dwellings, then were embellished with an array of Victorian jigsawn and turned trim. The house (N. R. Site No. 889) at 1007 N. McKinney is an exceptionally fine example of the U-plan type, and local selection of the T-plan is evident in the dwellings (N. R. Site Nos. 394 and 1106) at 708 E. Brown and 500 N. Main East.

The I-house, the most common house type of the Upland South for almost two centuries, was built with less frequency in the Lowland South and Southwest. The dwellings (N. R. Site Nos. 151 and 774) at 616 W. Denton and 708 N. Gaines are local expressions of this form.

Local architect Hix McCanless provided designs for many of the city's notable domestic, institutional, and commercial structures. Several of his most important buildings, including the imposing, crenelated first Knights of Pythias building, no longer stand. Significant extant structures include his 1910 Knights of Pythias building (N. R. Site No. 953), the house (N. R. Site No. 117) McCanless built for himself at 402 W. Tyler, and the 1902 Telfair House (N. R. Site No. 808) at 209 N. Preston. Like many architects of his time McCanless acted as something of an artist, recombining architectural elements from various styles and periods. City plat records reveal that he was also involved in surveying and platting several additions between 1913 and 1925, as both a civil engineer and later as the city engineer.

By the late nineteenth century the city had several lumberyards contracting for construction, including the J. D. Burr Company which operated until 1976, and was therefore no longer dependent on earlier links to East Texas and western Louisiana timber supplies. Successful businesses financed the construction of fine dwellings built in the areas west and south of the business district. Original city lots were generous and the parcel surrounding the dwelling was usually of sufficient size to accommodate a few livestock, a chicken house, or perhaps a garden or orchards. Historic photographs reveal that large, graceful, late Victorian and Neoclassical Revival dwellings, many surrounded by cast-iron or picket fences, filled the city at the turn of the century, although the majority of these structures have burned or disappeared during local renewal projects. Many of these striking dwellings are large traditional buildings, usually L-plan structures embellished by commonly

### National Register of Historic Places Inventory—Nomination Form

For NPS use only

Expires

OMB NO. 1024-0018

10-31-87

received

date entered

Continuation sheet

Item number 7

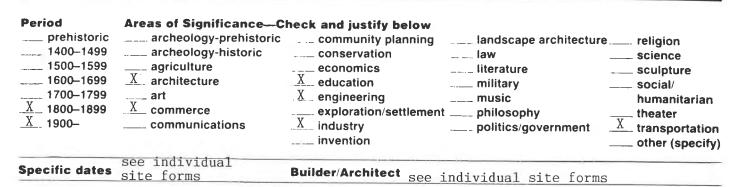
Page 5

employed stylistic details that were easily obtained from local lumberyards. Victorian versions, such as the house (N. R. Site No. 373) at 510 W. Brown, were marked by turned porch supports, balusters and spindles, and jigsawn bargeboards. The house (N. R. Site No. 797) at 807 N. Preston is an example of their Neoclassical Revival counterpart, easily identified by one-story classically influenced columns, or in some instances, two-story columns and dominant porticos. H. P. Barkley, yardmaster and conductor for the Houston & Texas Central, hired builder B. F. Sargeant in 1892 to construct his two-story frame dwelling (N. R. Site No. 947) at 709 N. Dallas St. Physician J. C. Loggins contracted with the J. D. Burr Lumber Company to build his 1898 dwelling (Survey Site No. 1266) at 110 N. Elm St., perhaps incorporating an 1872 house into the new structure. John S. Telfair, a conductor for the Houston & Texas Central, hired the most important architect in town, Hix McCanless, to design his house in 1902. Pearl Matthews hired building contractor A. Babb to erect his house (N. R. Site No. 854) in 1908 at 307 N. Sherman St. Only a few Georgian Revival dwellings were built in Ennis, and the house (N. R. Site No. 804) at 605 N. Preston is the best remaining example.

Bungalows are the twentieth-century building form that remain in greatest numbers. Between 1900 and 1920 the local population increased by 2000, and the bungalow - popularized in trade publications, women's magazines and periodicals concerned specifically with the building type - was recommended for its economy of scale and construction, picturesque appearance, and harmony with the surrounding landscape. The houses (N. R. Site Nos. 761 and 806) at 201 N. Gaines and 403 N. Preston illustrate the variety of details available to bungalow builders who rendered the form in one- and two-story versions. Simple builder's bungalows dominate, although the Novy House (N. R. Site No. 723) at 401 N. Clay, and the dwellings (N. R. Site Nos. 258 and 829) at 607 W. Baylor and 701 N. Preston, are examples of the more elaborate versions of this popular form that are found locally in significant numbers. Marked by exposed rafter ends, horizontal massing, and multiple rooflines, most bungalows were built by local lumber yards. Hix McCanless built at least two bungalows (N. R. Site Nos. 153 and 969) at 606 Denton and 501 S. Dallas. The later is an especially interesting synthesis of bungalow form and Neoclassical detail.

From 1930 to 1960 the city's population increased by less than 1000, and little building took place. Architectural change during the last fifty years has taken the form of remodeling or demolition. This trend has been reversed within the last five years, largely due to the efforts of the City of Ennis, the Main Street Project, and the Ennis Historical Society. Selected structures in both the commercial and residential areas have been sympathetically rehabilitated, and new construction is occurring, largely in outlying areas. The 1980 population of Ennis was 12,110.

### 8. Significance



Statement of Significance (in one paragraph)

### STATEMENT OF SIGNIFICANCE

The town of Ennis is situated in the Blackland Prairie region of north-central Texas, approximately ten miles west of the Trinity River. Founded by the Houston and Texas Central Railroad in 1872, the city's early appearance, physical growth, and economic well-being were inextricably linked to the railroad. Ennis thrived by the turn of the century, serving the region as a commercial center, much of it agriculturally related because of the city's central location in an area of large-scale cotton production. The city also became an important trade and social center for a sizable number of Czechs who took up cotton farming in eastern Ellis County in the 1870s and 1880s. Because of a strong and diversified economy, the town experienced its period of greatest physical expansion and population growth between 1890 and 1920. Almost all of the structures encompassed by this nomination document the physical appearance and historical events associated with this thirty-year interval. Largely due to fires and renewal projects, Ennis has lost a significant percentage of its original architectural and historical fabric. This nomination represents only a small portion of the rich resources once contained within the city's boundaries. A total of forty-four individual sites and one historic district are being nominated.

### Early History

Ellis County was formed in 1849 from parts of Navarro and Robertson counties during a period of rapid population expansion following the state's admission to the Union. Early settlers were involved in grain production and scattered in small communities throughout the county, a pattern still in evidence. The formation of towns all over the state was hastened by the arrival of rail lines, and such was the case in Ellis County. The building corps of the Houston and Texas Central Railroad reached the future site of Ennis in 1871, and the town was incorporated two years later under the Town and Village Act. W. G. Veale, a right-of-way agent for the railroad, contracted to survey the land. The original townsite was comprised of the David Rose survey of 300 acres and the Bundy survey of 347 acres. Theo Kosse, a civil engineer, surveyed and mapped the grid-plan townsite in August 1872. Paris and Clay streets formed the nominal east and west boundaries of the original townsite, while Madison and Moore streets enclosed the north and south ends.

### National Register of Historic Places Inventory—Nomination Form

For NPS use only received date entered

Continuation sheet	Item number 6	3 <b>Page</b> 1	

The town was named for an official of the H.& T.C. Railroad, Col. Cornelius Ennis. Originally from Bellevue, New Jersey, Ennis came to Texas in 1838, making his reputation as a successful businessman involved in cotton exporting and merchandising, and as mayor of Houston from 1856 to 1857. He was one of the founders of the Great Northern Railroad, and during his tenure with the Houston and Texas Central Ennis served as general superintendent, comptroller, and financial agent.

### Railroads, Agriculture, and Commerce

The Houston and Texas Central, which had begun building railroads in Texas by 1856, was one of six railroad companies operating in Texas before 1878 (Lorentz, 1935: 81). The line on which Ennis was founded ran from Houston to Red River City, five miles north of Denison, by way of Corsicana and Dallas. At Denison it connected to the Missouri, Kansas and Texas, completing the first through line from Texas to St. Louis. When the Houston & Texas Central was planning the line, Waxahachie, county seat of Ellis County, was the largest town in that part of North Texas along the intended route. Waxahachie was invited to offer the railroad a "bonus" for serving the town, but declined and was bypassed.

The line's competitive position was hurt by a change in the gauge of its rails at Corsicana, from a five-foot six-inch gauge south of Corsicana to a four-foot eight-inch gauge to the north. The narrower gauge matched that of northern railroads, but necessitated that all freight and passengers change cars in Corsicana until the gauge was standardized in 1878. Though it bought and extended several smaller rail lines, the Houston & Texas Central was often beset by legal and and financial difficulties, and in 1885 it was forced into a receivership. In 1889 its holdings became a part of the Houston and Texas Railroad, which was owned by Southern Pacific, though it continued to be known as the Houston and Texas Central.

City business and political leaders, including Joseph Baldridge, Mark Latimer, Pete Freeman and Leon Cerf, were diligent in their efforts to convince railroad officials to relocate the company's northern divisional headquarters, round house, and machine shops to Ennis. A local committee was successful in securing the \$25,000 and ninety acres of land requested by the Houston and Texas Central as a bonus, and in 1891 Ennis was made divisional headquarters for the line. At that time the roundhouse and machine shops were moved from Corsicana and rebuilt on a site north of town. One large brick shop and the roundhouse machinery (N. R. Site No. 1019) remain in use. The company placed its original freight and passenger depots on either side of the tracks just

### National Register of Historic Places Inventory—Nomination Form

For NPS use only received date entered

Continuation sheet

Item number 8

Page 2

north of Ennis Avenue, with the passenger depot to the east. Two buildings (N. R. Site Nos. 305 and 1074) originally used by the railroad and the Wells Fargo building (N. R. Site No. 1075) still stand on the site. All are within the Ennis Commercial Historic District.

In addition to providing employment for many and a stable financial underpinning for Ennis, the Houston & Texas Central created something of a company town by its involvement with many of the city's religious and public institutions. The company donated land to any group who wanted to build a church, and the offer was accepted by several denominations. The railroad contributed sixty percent of the \$7000 cost of erecting a Y.M.C.A. building, with the remainder financed by the citizens. Located on the north side of Baylor at Main, the Y.M.C.A. opened in 1901 and served as an important community facility. The company also provided for the construction of a hospital (razed), located at Kaufman and Gilmer, which served the town until a municipal hospital (razed) designed by local architect Hix McCanless was erected in 1924 at Lampasas and Chatfield.

Other rail companies contributed to the city's economic well-being and demographic expansion. The Texas Midland Railroad began as a fifty-two mile line between Garrett and Roberts, which was built in 1894 as the Northwest Division of the Texas Central. That same year it was extended from Garrett to Ennis and from Roberts to Greenville, and by 1896 it was completed to Paris. The railroad company offered sleeping-car service and a cafe car, with connections for through sleeping-car service to St. Louis. By 1901 the Houston and Texas Central and Texas Midland shared the Union Passenger Depot on E. Knox, while Texas Midland's freight depot was at E. Ennis and Breckinridge, next to the company's siding on Breckinridge. Southern Pacific bought the line in 1928, and the company continued to be an important major employer in Ennis. In 1935 the local payroll included nearly 500 persons.

In 1914 the Southern Traction Company completed a line of the interurban railway system which passed through Ennis en route from Dallas to Waco. The interurban railway network provided passenger service between urban centers in Texas from 1900 until the 1940s. The most extensive service was provided in Central and North Texas, with fewer lines connecting towns in South and West Texas. Most lines were electric railways, with a few operating gasoline motor cars.

Ennis lay between Corsicana and Dallas on the Southern Traction Company's electric railway. Sanborn Insurance maps reveal that by 1915 the interurban station (razed) was on the west side of N. Dallas between Knox and Baylor, but a new station (N. R. Site No. 999) was built on the southeast corner of N. Dallas and N. Baylor in 1923. Service was discontinued by mid-century.

### National Register of Historic Places Inventory—Nomination Form

For NPS use only received date entered

Continuation sheet

Item number 8

Page 3

During the period of incipient rail development Ennis, was also involved in the cattle industry and the city was linked by cattle trails to East Texas and Louisiana. Those same trails - over which thousands of longhorn cattle were driven east to meet northern trails to the Kansas and Missouri markets also connected the city to Jefferson, Texas and Shreveport, Louisiana, early suppliers of timber and milled lumber. Local trader James Mulkey became a wealthy man through his involvement with the cattle business, and he later made another fortune dealing in real estate. Mulkey thus provides an example of the changing nature of regional commerce as the cattle industry diminished in significance to be replaced by speculative capitalistic ventures, largely fueled by the prosperity and opportunity generated by the railroad.

The history of the railroads is closely tied to the growth of the cotton industry, and for nearly sixty years the two factors operated in tandum to provide for the town's economic well-being. Transportation of cotton was the major source of revenue for the railroads, and large-scale cultivation of cotton was profitable only if it reached distant markets. During the 1870s the development of rail connections to St. Louis made that city an important shipping point for cotton from North and East Texas en route to the East and to Europe. The amount of cotton received in St. Louis increased from 36,421 bales in 1872 to 324,284 in 1880, most of it grown in North and East Texas (Boehm, 1975: 14).

Between 1866 and 1878, cotton production in Texas quadrupled, from 245,000 to 1,105,000 bales. In post-Civil War Texas, the area of greatest production shifted from southeast Texas to the the Blackland Prairie region, a strip of land running roughly north-south from the Red River to central Texas. The arrival of rail service made it physically possible and economically viable to invest in substantial cotton production. Within a few decades the Blackland area dominated the state in cotton production (Boehm, 1975: 21). By this time Ellis County was producing over 50,000 bales annually, with the Ennis market handling 15,000 to 20,000 bales in a good crop year.

In 1885 the large Ennis Cotton Compress (N. R. Site No. 622) began operation with a capacity of 700 bales per day. The rail tracks were ringed by a number of cotton gins and warehouses, cotton yards and platforms, and flour and grist mills. By 1896 the Ennis Cotton Oil Company (N. R. Site No. 1166) complex had opened.

A. H. Rowe moved to Ennis in 1875 and opened a cotton gin and planing mill. The cotton gin, on N. McKinney between Knox and Baylor, was the first of four he would own by 1890. He sold the planing mill but was involved in contracting and building in the business district.

4

### United States Department of the Interior National Park Service

### National Register of Historic Places Inventory—Nomination Form

For NPS use only received date entered

Continuation sheet

Item number 8

Page

Ennis provided facilities for the processing, storage and transport of cotton and grains to markets in Dallas and Houston, as well as more distant destinations such as St. Louis and New Orleans. The number of gins and warehouses increased slowly through the first quarter of the twentieth century as additional facilities for storing and processing cotton, cottonseed, and cotton by-products appeared. Between 1909 and 1915 the City Mills opened a frame mill (razed) for processing flour, wheat, and corn. The operation expanded in 1917 when concrete grain elevators (Survey Site No. 357) were constructed.

Because of the capital it generated, and the population expansion and need for services created in its wake, the Houston & Texas Central was instrumental in the growth of the local mercantile community. A promotional brochure of 1881 identifies numerous grocery, dry goods, and clothing and drug stores. Hardware and farm implement stores, blacksmiths and wagon shops, lumberyards, mills and gins, harness and saddle shops, and brick yards all were advertised. Four carpenters and builders and two painters are listed, and the services of shoemakers, a barber, a photographer, a milliner, and a dressmaker were also available. Nine physicians and five lawyers had opened offices in Ennis, as had three real estate agents.

Banking services had been available in the city for nearly a decade when Joseph Baldridge built the Ennis National Bank (N. R. Site No. 324) at 110 W. Ennis. Baldridge, a prominent businessman, was directly involved in attracting the railroad shops and roundhouse to Ennis, and became the owner of the Ennis Cotton Compress in 1896. A second bank, the Peoples' National Bank, opened in 1886.

By the late nineteenth century a number of lumberyards had opened in Ennis, a situation repeated in towns throughout the state as rail service provided a cheap and dependable source of lumber and growing populations provided the demand for supplies. Accordingly, Ennis was no longer dependent on lumber supplies from East Texas and western Louisiana.

The S. Q. Carey Lumberyard at Knox Street, and the M. T. Jones Lumberyard at Crockett Street, are shown on the 1884 Sanborn map, both located adjacent to the railroad tracks. The M. T. Jones concern had a large mill in Houston that in 1901 advertised a capacity of 300,000 board feet per day and seven yards around the state. By 1896 the Ennis Lumber Company had taken over the former site of M. T. Jones, while A. Gilmer had the Carey yard. Three more yards had opened by 1896, including the J. D. Burr Lumber Company, which operated until 1976. None of these businesses have survived.

## United States Department of the Interior For NPS us National Park Service For NPS us National Register of Historic Places received Inventory—Nomination Form date enter

For NPS use only received date entered

Continuation sheet	Item number 8	Page 5

Two planing mills were in operation at different times prior to 1890, but did not remain for long. In 1885 W. B. Davenport was operating a planing mill, sash and door factory on McKinney between W. Knox and W. Ennis. The abundance of lumberyards and the dearth of planing mills indicates that milled lumber was readily available. The proximity of the railroad suggests that house kits were also available, and they may have been a common source of vernacular dwellings for the town.

Lumberyards were responsible for the majority of area construction, but when professional design services were necessary many city residents called upon the well-known local architect Hix McCanless. McCanless was born in Tennessee in 1868, and as a young boy moved to Ennis just as the rail lines arrived. He received his professional training at Texas A&M College and returned to Ennis at the turn of the century, advertising his practice in the local newspaper. City plat records reveal that McCanless was also involved in surveying and platting several additions between 1913 and 1925, as both a civil engineer and later as the city engineer. In his capacity as city engineer McCanless was responsible for the brick paved streets in the business district.

Extant residences designed by McCanless include the Dr. Clark House at 510 N. Preston (Site No. 834), the Telfair Residence at 209 N. Preston (N. R. Site No. 953), the Thomas House at 506 W. Denton (Site No. 156), the Matthews-Templeton House at 606 W. Denton (N. R. Site No. 153), and the McCanless House at 402 W. Tyler (N. R. Site No. 117).

His commercial structures include the 1904 John Rowe Building at 101-105 S. Dallas (N. R. Site No. 351), the Moore Building at 101 N. Main W. (N. R. Site No. 1047), the Knights of Pythias Building at 215 N. Dallas (N. R. Site No. 953), the Alexander Building at 200 W. Ennis (N. R. Site No. 321), and the Allen Building at 204-206 W. Ennis (N. R. Site No. 320). He also designed the Masonic Lodge (N. R. Site No. 955), City Hall Building (N. R. Site No. 420), the Alamo School (razed), the rectory of the old Catholic church on Preston (razed), and the Ennis National Bank (N. R. Site No. 322) occupied from 1917-1922 on the corner of W. Ennis Avenue and N. Dallas.

### Demographics

Prior to the arrival of the rail line the area was sparcely populated, with only twenty-four settlers, most of them farmers, documented. Providing evidence of the impact of the rail line, the population of Ellis County nearly tripled in the decade between 1870 and 1880, from 7514 to 21,294. Settlers migrated from the Upper South (especially Tennessee), the Lower South, other

### National Register of Historic Places Inventory—Nomination Form

For NPS use only received date entered

Continuation sheet	Item number 8	Page 6

parts of Texas, and Europe. The 1880 census listed a population of 1351, with merchant and farmer cited as the most common occupation. After the Houston and Texas Central selected Ennis as its Divisional Headquarters in 1891, the city's population more than doubled in the next nine years following 1890.

Beginning in the third quarter of the nineteenth century, a small number of German and Hungarian immigrants and a significant number of Czechs settled in Ellis County. Most Czech immigrants were involved in the cultivation of cotton and choose to settle in eastern Ellis County in the sandy-loam area, which did not require clearing. The land was more expensive but could be put into production faster than the more fertile Blackland prairie which was heavily timbered. Other Czechs settled in Ennis opening grocery stores, a saddle and harness shop, a saloon, a bottling works, the Henry Maresh Photography Studio, and the Hanus Cotton Gin (Valek, 1983: 50-53).

The Czech culture in Ennis remains most visible and distinct in their religious institutions. The Czech Moravian Church was organized in 1901, and the church built in 1910. A Bohemian Catholic Mission Church appears on the 1915 Sanborn Map, along with three other Catholic churches. Also in 1901, the Czech members of St. Joseph's R. C. Church split off and started St. John Nepomucene. In 1938 St. John's erected a new sanctuary (Survey Site No. 1200) on S. Paris that is distinguished by its ornate stencilling and interior painting.

Ennis has had a sizeable black community, comprising over a quarter of the town's population in the Federal Census for 1910 and for 1920. In the 1910 Census, the vast majority of blacks listed Texas as their place of birth, and most were employed as laborers or servants. Blacks established themselves in neighborhoods in the northeaster and western sections of town and early twentieth-century Sanborn maps reveal that black businessmen were operating a drugstore and restaurant in the city's commercial district.

The city also had a small Jewish community. Merchants such as Pete Freeman and the Cerf brothers were active in the successful efforts to attract the division headquarters, machine shops and roundhouse to Ennis, as well as in local government and civic affairs. William Jolesch settled in Ennis in 1875 and operated a dry goods store (N. R. Site No. 1048) for many years. His son Ike was a well-known businessman and banker whose house at 504 W. Knox (N. R. Site No. 274) still stands. Edmond Raphael served as President of the First National Bank of Ennis and built the finely executed Neoclassical Revival style house (N. R. Site No. 316) at 500 W. Ennis.

### National Register of Historic Places Inventory—Nomination Form

For NPS use only received

date entered

Continuation sheet

Item number 8

Page 7

### Social Life

Public social life was centered in the town's saloons, restaurants, the opera house, and hotels. But the activities sponsored by fraternal and literary organizations, women's clubs, churches, and the Y.M.C.A. involved far wider participation. By 1915 citizens could spend the evening in one of the city's two "moving picture" theaters. The Masons organized early in the town's history and a Masonic Lodge is shown on every set of Sanborn maps. Their present, severely altered facility (N. R. Site No. 955) was designed by Hix McCanless. Area Czechs also formed a number of fraternal and social organizations, some of which continue to meet, such as the S.P.J.S.T. (Czech Benevolent Society of Texas) and the SOKOL, an organization which emphasizes physical fitness and the preservation of Czech culture.

### Public Services

Ennis built its first public school building in 1884, but by 1881 had at least one private school, the West Hill Academy. By 1907 Ennis had four ward schools, including a high school and a black school. The First Ward school was on the southwest corner of Paris and Lampasas, the Second Ward at 800 W. Lampasas, the Third Ward school or high school in the 500 block of N. Gaines, and the Fourth Ward school was on Martin Luther King St. (formerly Gilmer Street) between Ripley and Paris. None of the buildings stand. The well-known Ft. Worth firm of Sanguinet and Staats designed the city's high school (N. R. Site No. 758), now used as a junior high facility, in 1916. In the late nineteenth century, Sanguinet had supervised construction of the Ellis County Courthouse (listed in the National Register, 1975) in Waxahachie, and the firm was later known for their handsome high-rise office buildings constructed in the state's urban centers during the first decades of the twentieth century.

Electricity and water were originally provided by the Ennis Water and Light Company, a syndicate financed by interests in Ennis, Dallas, and St. Louis. For nearly two decades after its founding Ennis had only wells for its water supply, as indicated on the 1885 Sanborn map which shows from one to four wells on each block. The three cotton gins and grist mills had their own reservoirs. In 1891 the first of two large, public reservoirs was built, a forty-three acre lake now called Old Lake (N. R. Site No. 785) at what was then the north end of town. It was connected to two hydrants in the residential part of Ennis and one in the commercial district. The lake was constructed to fulfill a condition of the contract between the city and the Houston and Texas Central, in which the rail company agreed to relocate its divisional headquarters, roundhouse, and machine shops to Ennis in 1891. The city built the lake to furnish a water supply to rail facilities.

Continuation sheet

### **National Registe** Inventory-Nomi

For NPS use only
received
date entered
Page 8

OMB NO. 1024-0018

10-31-87

Expires

By 1896 a second lake, New Lake (Survey Site No. 1285), had been constructed, as well as a water system consisting of a hundred-foot standpipe for pressure to thirty-four hydrants. By 1909 a water tank with a capacity of 84,000 gallons was added to the system.

### Post-1920 Development

Ennis settled into a period of stability from 1920 to 1950, as the population remained between 7000 and 8000. Agriculture continued as the major local industry, while the influence of the railroads diminished when Southern Pacific closed its division yard. By mid century many previously prominent industries, such as the cotton oil mill, had phased out their services and had been replaced by new, specialized industries. Because of the small population growth and slow pace of the economy, the city changed little physically until the 1950s, when an influx of new commuter residents arrived. The completion of Interstate Highway 45 just east of Ennis made the commute to downtown Dallas an easy thirty-minute drive. The small-town ambience, the reduced cost of living, and the affordable stock of old houses attracted newcomers to Ennis. Recognizing the economic and aesthetic potential of the city's remaining historic structures, citizens organized the Ennis Heritage Society in 1981. The City supported local preservation efforts by participating in the Main Street Program and initiating the city-wide survey of historic resources in 1984-85.

While not as diversified as in its peak years, the Ennis Commercial Historic District has experienced a renewal largely due to efforts of the Main Street Program. The commercial district has remained intact as the dominant local shopping and business center, since competing suburban centers have yet to develop in Ennis.

### 9. Major Bibliographical References

See continuation sheets

	ical Data		
Acreage of nominated property Quadrangle name Ennis East ITM References	, lexas	forms	Quadrangle scale $\frac{1:24000}{1:24000}$
See individual site for Zone Easting	orms I I I I I I Iorthing	B Zone	Easting Northing
see individual s			
st all states and counties to N/A		g state or co	ounty boundaries
ite			code
1. Form Prep		ounty	COUE
anization City of Ennis			ate July 1985 Iephone (512)-459-4464
ortown Austin		st	ate Texas
2. State Hist	oric Preserv	ation	<b>Officer Certification</b>
	s property within the state is (#1019) X_ state X lo	(remain	der)
e evaluated significance of this national the designated State Historic 5), I hereby nominate this prop cording to the criteria and proc	_X_ state X_ loc Preservation Officer for the I erty for inclusion in the National redures set forth by the National	(remain cal National Histo onal Register	ric Preservation Act of 1966 (Public Law 89- and certify that it has been evaluated
e evaluated significance of this national the designated State Historic 5), I hereby nominate this prop cording to the criteria and proc ate Historic Preservation Office	(#1019) _X_state X_ loo Preservation Officer for the I erty for inclusion in the National redures set forth by the National er signature	(remain cal National Histo onal Register	ric Preservation Act of 1966 (Public Law 89– and certify that it has been evaluated
e evaluated significance of this national the designated State Historic 5), I hereby nominate this prop cording to the criteria and proc ate Historic Preservation Office State Historic Pres For NPS use only	(#1019) _X_state X_ loo Preservation Officer for the I erty for inclusion in the National redures set forth by the National er signature	(remain cal National Histo onal Register onal Pack Ser	ric Preservation Act of 1966 (Public Law 89- and certify that it has been evaluated
e evaluated significance of this 	<u>X</u> state <u>X</u> loo Preservation Officer for the left erty for inclusion in the National redures set forth by the National er signature Servation Officer	(remain cal National Histo onal Register onal Pack Ser	ric Preservation Act of 1966 (Public Law 89– and certify that it has been evaluated
e evaluated significance of this national a the designated State Historic 5), I hereby nominate this prop cording to the criteria and proc ate Historic Preservation Office e State Historic Preservation Office For NPS use only	<u>X</u> state <u>X</u> loo Preservation Officer for the left erty for inclusion in the National redures set forth by the National er signature Servation Officer	(remain cal National Histo onal Register onal Pack Ser	and certify that it has been evaluated when the second sec

GPO 911-399

.· orm	10-900-a
-2)	

### National Register of Historic Places Inventory—Nomination Form

For NPS use only received

date entered

Continuation sheet	Item number all	Page 1
TEXAS HISTORIC SITES INVENTORY FO	ORM – TEXAS HISTORICAL COMMISSI	ON (rev.8-82)
County Ellis	5. USGS Quad No. 3296-242	Site No. 258 -
City/Bural Ennis EN	LITM Sector 722-3578	
2 Name G. G. Dunkerly House	6. Date: Factual	Est1920
Address 607 W BAYLOR	7. Architect/Builder Unknown	
	Contractor	
3.Owner K. C. Titsworth Address P.D. Box 117, Ennis 6	8. Style/Type Bungalow	
Address P.O. Box 117, Ennis 🗠	9. Original Use <u>residential</u>	
4 Block/Lot OTS/B1k 246/ Lot 6, W 1/2 of 7	7 Present Use residential	
D.DescriptionBungalow plan: two-story fram	me dwelling w/ wood shingle s	siding;
gable roof w/ composition shingles	and exposed rafter ends; woo	d sash double-
hung windows w/ multipane sash over	r single sash; single-door pr	imary entrance
w/ transom; one-bay porch w/ gable	roof across entry bay only;	squared
Present ConditionGood		
2. Significance ARCHITECTURE: Massing, ext	tensive use of stick brackets	, jig-sawn
extended rafter ends and wood shing	gle sheathing retaining the c	priginal stained
finish contribute to this most succ	cessful local example of a "S	iwiss Lhalet"
B. Relationship to Site: Moved Date west of the CBD; located on a corne	er lot.	
A Bibliography TAX ROLL, CITY DIRECTORY, SANBORN N	15. Informant Sugar Glaspy	
TAX ROLL, CITY DIRECTORY, SANBORN I	MAB. Recorder <u>Hardy-Heck-Moore</u>	Date July 1985
DESIGNATIONS	PHOTO D	
RIS NoOld THC Code	B&W 4×5s	Slides 4
RTHL HABS (no.) TEX		
R: Individual Historic District	YEAR DRWR ROLL FRM	E ROLL FRME
Thematic Multiple-Resource	1 17	7 to
NR File Name	39 32	to 39 36
		to
CONTINUATION	N PAGE	No. <u>2</u> of
TEXAS HISTORIC SITES INVENTORY F	ORM - TEXAS HISTORICAL COMMISS	ION (rev.8-82)
1. County Ellis ELL	5. USGS Quad No3296-242	Site No. 258
	UTM Pt14/722800/3578900	)
City/Bural Ennis EN		
City/Rural_EnnisENENENENENEN	Acreageless than one acr	- e

chimney; large triangular braces, shingle sheathing and second floor balcony suggest a "Swiss chalet." Extended rafter ends, porch supports, and fenestration typical of bungalow type; side porch screened. Early or original exterior color scheme has survived. Significance continued: bungalow. This was the home of G. G. Dunkerly in

Significance continued: bungalow. This was the home of 6, 6, bunkerly in the 1920s and 1930s. He was president and manager of Ennis Tag and Printing Co. (United Publishing Co.) and a member of a pioneer Ennis family.

NPS Form 10-900-a (3-82)

### **United States Department of the Interior National Park Service**

### **National Register of Historic Places** Inventory-Nomination Form

For NPS use only received

1. County ELLIS E City/Rural ENNIS E 2. Name Barrington House Address 206 W BELKNAP	RY FORM — TEXAS HISTORICAL COMMISSIO         LL         5. USGS Quad No.         3296-214         UTM Sector         723-3579         6. Date:	
1. County ELLIS E City/Rural ENNIS E 2. Name Barrington House Address 206 W BELKNAP	LL 5. USGS Quad No. 3296-214 UTM Sector 723-3579	
2.Name Barrington House Address 206 W BELKNAP	N UTM Sector_723-3579	
Address 206 W BELKNAP	6 Date: Eactual	
Address 206 W BELKNAP		Est. 1915
	7. Architect/Builder Unknown	
	Contractor	
3.Owner James Scott McCain Address 204 W. Belknap, 75119 4.Deekilet DIS(Blk 62(hot 3 - 5-1/2 of	8. Style/Type Bungalow	
Address 204 W. Belknap, 75119	9. Original Useresidential	
4. BIOCK/LOL 0187 DIN 027 EUC 3. E 172 UT	Present Use residencial	
0. Description Bungalow plan; one-and-a-	hait-story trame dweliing; w/ 11.	7/121 siding:
dable root w/ composition shing.	les and exposeo rafter ends; wood	i sash double-
nung windows w/ 1/1 lights; sin	gle-door primary entrance; two-ba	ay porch w/
gable root across 5. elev.; into	erior brick chimney; multiple roo	of planes;
I. Present Condition <u>excellent</u>		
2. Significance ARCHITECTURE: The most	notable early twentleth-century	house form in
exemplifier The work burnele	ungalow which this house success	ruily
	w details of low-pitch, multiple	-t
3. Relationship to Site: Moved Date	or Original Site (describe) <u>In a r</u>	residential area
west of the CBD.		
L Bibliography	15. Informant	
THA ROLL, OTT DIRECTORY, SHADO	An Im6. Recorder	DateUIV 176
DESIGNATIONS	PHOTO DA	TA
RIS NoOld THC Code	B&W 1×50	Slides 1
	35mm Negs	
E: Individual Historic District	YEAR DRWR ROLL FRME	ROLL FRM
Thematic Multiple-Resource	3 10	
NR File Name	58 16	to
ier		to
CONTINUA	TION PAGE	No of
TEXAS HISTORIC SITES INVENTOR	RY FORM — TEXAS HISTORICAL COMMISSIO	DN (rev.8-82)
		. ,
. County _ELLIS EL		Site No 227
	UTM Pt. <u>14/723080/3579240</u>	
NameBarrington_House	Acreage less than one acre	
	ed and exposed rafter ends, short	
	decorative gable timbering, typic	al bungalow
features.		
Significance continued: exposed	) rafters and grouped windows con	trast to the
setback two-story sleeping area.	, classically detailed corner pil Canless' work) and atynical stou	asters (associ-

columns on piers as porch supports. This house was built for Thad and Kate Barrington.

OMB NO, 1024-0018 Expires 10-31-87

date entered

### National Register of Historic Places Inventory—Nomination Form

For NPS use only received date entered

Continuation sheet	Item number all	Page 5
TEXAS HISTORIC SITES INVENTOR	Y FORM – TEXAS HISTORICAL COMMI	SSION (rev 8-82)
1 County ELLIS	L 5. USGS Quad No 3296-242	
City/Rural_ENNIS_EI	N UTM Sector_723-3578	Site No
2.Name Jesse and Mary Story House	6 Date: Factual	Est 1885
Address510 W BROWN	7. Architect/Builder	
	Contractor	ſ
3.OwnerA. C. & Kathleen Woodard	8. Style/Type L-plan	
Address <u>510 W. Brown</u> 4.Block/Lot <u>OTS/Blk 202/ Lots 4,5</u>	9. Original Use residential	
4.Block/Lot	Present Use residential	
0.Description L-plan; two-story, frame (		
composition shingles w/ jig-sawr		
lights; single-door primary entr		
within S. elev.; turned wood pos	sts; turneo wood balusters; ir	TEFIOF DFICK
1. Present Condition <u>fair</u> 2. Significance ARCHITECTURE: The most	intact and one of the carlier	t two-story Lablan
dwellings remaining in the city		
plan_type. Restrained architect		
3. Relationship to Site: Moved Date		
west of the CBD.		
4. Bibliography "Ennis & Her Surroundings	5 "15 Informant A. C. & Kathles	en Woodard
TAX ROLL, CITY DIRECTORY, SANBOR	RN MA6. Recorder Hardy-Heck-Mod	pre Date July 1985
DESIGNATIONS		D DATA
IRIS NoOld THC Code		
RTHL HABS (no.) TEX	35mm Negs	
R: Individual Historic District	YEAR DRWR ROLL F	RME ROLL FRME
Thematic Multiple-Resource	14	32 to
NR File Name	48	2 to 48 8
her		to
CONTINUA	TION PAGE	No. <u>2</u> of
TEXAS HISTORIC SITES INVENTOR	Y FORM TEXAS HISTORICAL COMMI	SSION (roy 8 82)
		001014 (Iev.0-02)
1. County_ELLISEL	L 5. USGS Quad No. 3296-242	Site No 373
City/Rural_ENNISEN	UTM Pt. 14/723040/35787	
2.NameJesse and Mary Story House	Acreage less than one a	acre
Description continued: chimneys		
to porch trim; gable end details	s and jig-sawn corner brackets	5.
Significance continued: and por		
successful realtor in Ennis duri	ng the late nineteenth and ea	arly twentieth

significance continued: and porch. This was the home of J. W. Story, a successful realtor in Ennis during the late nineteenth and early twentieth centuries. While a resident of the house, he served as a city councilman for many years. He sold the property in 1911. By 1922 John Lockart, a conductor with the H. & T.C. Railroad, purchased the dwelling.

**Continuation sheet** 

### **United States Department of the Interior National Park Service**

### **National Register of Historic Places Inventory**—Nomination Form

For NPS use only received

Page 3

date entered

City/Rural_ENNIS       EN         2. Name6.1         Address_708_E_BROWN         3. Owner_Henry C. Bryant			
2. Name         6. I           Address         708 E BROWN         7. /           3. Owner         Henry C. Bryant         8.9	Date: Factual Architect/Builder Unknown	Est190	
Address 708 E BROWN 7.7 3.Owner Henry C. Bryant 8.9	Architect/Builder Unknown		0
	O turn turn		
	Contractor		
Address 708 E. BEDWD	Style/Type		
Address 9.0	Original Useresidential		
Address 708 E. Brown 9.0 4.Block/Lot Highland/Blk 8/Lot 4,5	Present Useresidential		
10.Description <u>T-plan</u> ; one-story, frame dwellin	o w/ weatherboard siding;	gable roof	
w/ composition shingles; wood sash, do			
single-door entrances; two-bay porch;			
turned wood posts; unusual in that the	porch does not follow the	contours of	
11. Present Condition good	1 11/ <u>3</u> kk-		
12. SignificanceARCHITECTURE: This atypical T			ā
tion of a simple vernacular house into			1
expansion of an L-plan to a T-plan by			
I3. Relationship to Site: Moved Date or ( east of the CBD.	Original Site <sup>*</sup> (describe) <u>In a r</u>	esidential a	rea
14 Bibliography 15 I	Informant		
TAX ROLLS, CITY DIRECTORY, SANBORN M&.	Recorder <u>Hardy-Heck-Moore</u>	DateJul	y 1985
DESIGNATIONS	PHOTO DAT	Ā	
NRIS NoOId THC Code	$B\&W 4 \times 5s$	Slides 3	
RTHL HABS (no.) TEX			
R: Individual Historic District	YEAR DRWR ROLL FRME	ROLL	FRME
Thematic Multiple-Resource	17 22	to	
NR File Name	46 4	to 46	8
lher		to	
CONTINUATION PAG	25	No. <u>2</u>	of
CONTINUATION FAC	dL	NO. <u></u>	_ 01
TEXAS HISTORIC SITES INVENTORY FORM	- TEXAS HISTORICAL COMMISSIC	N (rev.8-82)	
1 County ELLIS ELL 5.0	USGS Quad No. 3295-241	Site No.	394
City/Bural ENNIS EN	LITM Pt 14/724080/3579380		
2. Name	Acreage less than one acre		

Item number all

Significance continued: soon after construction. It survives as the most substantial example of this plan type of the limited number constructed locally.

000000	1024-001
Expires	10-31-8

### National Register of Historic Places Inventory—Nomination Form

received date entered

For NPS use only

Continuation sheet	Item number all	Page 4
	FORM – TEXAS HISTORICAL COMMISS	ION (rev.8-82)
1. County ELLIS EL City/Bural ENNIS EN		Site No412
		1905
2.NameAddress509_W_BROWN	7 Architect/Builder Unknown	ESI
	Contractor	
3.Owner Randy Boston Address 509 W. Brown, 75119	8.Style/Typemodified L-plan	
Address 509 W. Brown, 75119	9. Original Use <u>residential</u>	
4, BIOCK/LOT UIS/BIK ZVI/LUL B. W SATE U	Present Use residential	
10.Description <u>Modified L-plan</u> : two-story		
composition shingles; wood sash,		
primary entrance w/ transom; L-s		
Doric columns; interior brick ch	imneys; paired porch supports i	rame entry
11. Present Condition good		
12. Significance ARCHITECTURE: With an av		
of Victorian-era dwellings, this		
and bungalow details to create and		
13. Relationship to Site: Moved Date west of the CBD.	or Original Site (describe)	residencial area
	dE lafa and	
14. Bibliography	15. INTORMANT Hardy-Hark-Monre	B Data July 1985
AR ROLL, SITE DIRECTORY, SHADOR	THE RECORDER HE WITCH HOUSE	Date
DESIGNATIONS	PHOTO D	ATA
NRIS NoOId THC Code	B&W 4×5s	Slides6
RTHL HABS (no.) TEX	35mm Negs	
R: Individual Historic District	YEAR DRWR ROLL FRM	E ROLL FRME
Thematic Multiple-Resource	12 10	5A to
NR File Name	41 6	to 41 12
ther		to
CONTINUAT	ION PAGE	No. <u>2</u> of
TEXAS HISTORIC SITES INVENTORY	FORM-TEXAS HISTORICAL COMMISS	ION (rev.8-82)
1. County ELLIS ELL		
City/Rural ENNIS EN		
2. Name	Acreage <u>less than one acr</u>	<u>е</u>
Benerickies erstiscents (		
Description continued: and rest	on shingled pedestal. Single	bellcast hipped
dormers break facade roofline.		

Significance continued: century eclectism.

### **National Register of Historic Places Inventory**—Nomination Form

For NPS use only received date entered

City/Rural_ENN15       EN       UTM Sector_722         2. NameJce_Novy_House       6. Date: Factual	ad No. <u>3296-242</u> or <u>722-3578</u> ctual <u>Contractor</u> <u>Frairie</u> se <u>residential</u> se <u>residential</u> veneer; hip roof w/ g French windows. nu som; three-bay porch ck chimneys. Two-st sition of bungalow d th Texas architectur form in Ennis. Hor ite "(describe) in a r t. <u>Hardy-Heck-Moore</u> PHOTO DAT 4×5s Negs	Site No723 Est1915      
1. County ELLIS       ELL       5. USGS Ouad No. UTM Sector_722         2. NameJceNovy House       6. Date: Factual	ad No. <u>3296-242</u> or <u>722-3578</u> ctual <u>Contractor</u> <u>Frairie</u> se <u>residential</u> se <u>residential</u> veneer; hip roof w/ g French windows, nu som; three-bay porch ck chimneys. Two-st sition of bungalow d th Texas architectur form in Ennis. Hor ite "(describe) <u>in a r</u> t. <u>Hardy-Heck-Moore</u> PHOTO DAT 4×5s Negs R DRWR ROLL FRME 10 2A	Site No723 Est1915      
2. Name       Joe Novy House       6. Date: Factual         Address       401 N CLAY       7. Architect/Builder         3. Owner       Charles J. Novv       8. Style/Type       Fra         Address       401 N. Clay, 75119       9. Original Use       r         Address       401 N. Clay, 75119       9. Original Use       r         Allock/Lot       Aldridge/Lots       16 to 24       9. Present Use       r         O. Description       Bungalow plan; frame dwelling w/ brick venee       tile w/ deep overhang; wood sash, double-hung Fren         varies; single-door primary entrance w/ transom; t       across E. elev. w/ brick piers; exterior brick chi         1. Present Condition       excellent         2. Significance       ARCHITECTURE; This impressive composition         suggests the Prairie School influence on north Tex       fact, the outstanding example of the Prairie form         3. Relationship to Site:       Moved       Date       or Original Site         Morthwest of the CBD; located on a corner lot.       4.       Bibliography       15. Informant         TAX ROLL, CITY DIRECTORY, SANBORN MA®. Recorder       Har         DESIGNATIONS       Styme Presource       Styme Presource         NR File Name       Multiple-Resource       Styme Presource         NR File Name	ctual Contractor Frairie seresidential seresidential veneer; hip roof w/ g French windows, nu som; three-bay porch ck chimneys. Two-st sition of bungalow d th Texas architectur form in Ennis. Hor ite *(describe) in a r t. 	gables w/ mber of lights w/ gable roof ory porch etailing e and is, in izontal lines esidential area Date July 198 A
3. Owner       Charles J. Novv       8. Style/Type       Fra         Address       401 N. Clay, 75119       9. Original Use       r         4. Block/Lot       Aldridge/Lots 16 to 24       Present Use       r         0. Description       Bungalow plan; frame dwelling w/ brick venee       transom; t         11 e       w/ deep overhang; wood sash, double-hung Fren       varies; single-door primary entrance w/ transom; t         across E. elev.       w/ brick piers; exterior brick chi         1. Present Condition       excellent         2. Significance       ARCHITECTURE: This impressive composition         suggests the Prairie School influence on north Tex       fact, the outstanding example of the Prairie form         3. Relationship to Site:       Moved       Date       or Original Site       %	Frairie         se       residential         se       residential         veneer; hip roof w/         g French windows, nu         som; three-bay porch         ck chimneys. Two-st         sition of bungalow d         th Texas architectur         form in Ennis. Hor         ite       *(describe)         in a r         t.         Hardy-Heck-Moore         PHOTO DAT         X5s         Negs         R       DRWR         10       2A	gables w/ mber of lights w/ gable roof ory porch etailing e and is, in izontal lines esidential area Date July 198 A
D. Description	yeneer; hip root w/ g French windows, nu som; three-bay porch ck chimneys. Two-st sition of bungalow d th Texas architectur form in Ennis. Hor ite "(describe) in a r t. Hardy-Heck-Moore PHOTO DAT X-5s Negs R DRWR ROLL FRME 10 2A	gables w/ mber of lights w/ gable roof ory porch etailing e and is, in izontal lines esidential area DateJuly 198 A
D. Description	yeneer; hip root w/ g French windows, nu som; three-bay porch ck chimneys. Two-st sition of bungalow d th Texas architectur form in Ennis. Hor ite "(describe) in a r t. Hardy-Heck-Moore PHOTO DAT X-5s Negs R DRWR ROLL FRME 10 2A	gables w/ mber of lights w/ gable roof ory porch etailing e and is, in izontal lines esidential area DateJuly 198 A
D. Description	yeneer; hip root w/ g French windows, nu som; three-bay porch ck chimneys. Two-st sition of bungalow d th Texas architectur form in Ennis. Hor ite "(describe) in a r t. Hardy-Heck-Moore PHOTO DAT X-5s Negs R DRWR ROLL FRME 10 2A	gables w/ mber of lights w/ gable roof ory porch etailing e and is, in izontal lines esidential area DateJuly 198 A
tile W/ deep overhang; wood sash, double-hung Fren         varies; single-door primary entrance W/ transom; t         across E. elev. W/ brick piers; exterior brick chi         Present Condition	g French windows, nu som; three-bay porch ck chimneys. Two-st sition of bungalow d th Texas architectur form in Ennis. Hor ite *(describe)in a r t. 	mber of lights w/ gable roof ory porch etailing e and is, in izontal lines esidential area Date July 198 A
varies; single-door primary entrance w/ transom; t         across E. elev. w/ brick piers; exterior brick chi         Present Condition       excellent         Significance       ARCHITECTURE: This impressive composition         suggests the Prairie School influence on north Tex         fact, the outstanding example of the Prairie form         B. Relationship to Site: Moved       Date         or Original Site       %         northwest of the CBD; located on a corner lot.         Bibliography       15. Informant         TAX ROLL, CITY DIRECTORY, SANBORN MARE. Recorder       Har         DESIGNATIONS         RIS No.       Old THC Code         B&W 4×5s       35mm Negs         Strict       Multiple-Resource         NR File Name       YEAR DRV         er       CONTINUATION PAGE         CONTINUATION PAGE         CONTINUATION PAGE         ELL S. USGS Quad No         City/Rural ENNIS       ELL       5. USGS Quad No	som; three-bay porch ck chimneys. Two-st sition of bungalow d th Texas architectur form in Ennis. Hor ite *(describe)in a r t. 	<pre>w/ gable roof ory porch etailing e and is, in izontal lines esidential areaDateJuly 198 A</pre>
across E. elev. w/ brick piers; exterior brick chi         Present Condition       excellent         Significance       ARCHITECTURE: This impressive composition         suggests the Prairie School influence on north Tex         fact, the outstanding example of the Prairie form         Relationship to Site:       Moved         Date       or Original Site         northwest of the CBD; located on a corner lot.         Bibliography       15. Informant         TAX ROLL, CITY DIRECTORY, SANBORN MARE. Recorder       Har         DESIGNATIONS         RIS No.       Old THC Code       B&W 4×5s         Individual       Historic District       YEAR DRV         Individual       Historic District       YEAR DRV         er       CONTINUATION PAGE	ck chimneys. Two-st sition of bungalow d th Texas architectur form in Ennis. Hor ite *(describe) in a r t. Hardy-Heck-Moore PHOTO DAT *X5s Negs R DRWR ROLL FRME 10 2A	ory porch etailing e and is, in izontal lines esidential area DateJuly 198 A
Present Condition <u>excellent</u> Significance <u>ARCHITECTURE</u> : This impressive composition suggests the Prairie School influence on north Tex fact, the outstanding example of the Prairie form Relationship to Site: Moved Date or Original Site *( northwest of the CBD; located on a corner lot. Bibliography 15. Informant TAX RULL, CITY DIRECTORY, SANBORN MARE. Recorder Har DESIGNATIONS RIS NoOld THC Code B&W 4×5s I RTHL HABS (no.) TEX 35mm Negs I Individual Historic District YEAR DRV CONTINUATION PAGE TEXAS HISTORIC SITES INVENTORY FORM TEXAS HISTORIC County <u>ELLIS</u> ELL 5. USGS Quad No City/Rural IN IS ELL 5. USGS Quad No	sition of bungalow d th Texas architectur form in Ennis. Hor ite "(describe) <u>in a r</u> t. <u>Hardy-Heck-Moore</u> PHOTO DAT X-5s Negs R DRWR ROLL FRME 10 2A	etailing e and is, in izontal lines esidential area DateJuly 198 A
SignificanceARCHITECTURE: This impressive composition     suggests the Prairie School influence on north Tex     fact, the outstanding example of the Prairie form     Relationship to Site: Moved Date or Original Site %	th Texas architectur form in Ennis. Hor ite *(describe) <u>in a r</u> t. <u>Hardy-Heck-Moore</u> PHOTO DAT *×5s Negs R DRWR ROLL FRME 10 2A	e and is, in izontal lines esidential area DateJuly 198 A
suggests the Prairie School influence on north Tex fact, the outstanding example of the Prairie form         Relationship to Site: Moved Date or Original Site *( 	th Texas architectur form in Ennis. Hor ite *(describe) <u>in a r</u> t. <u>Hardy-Heck-Moore</u> PHOTO DAT *×5s Negs R DRWR ROLL FRME 10 2A	e and is, in izontal lines esidential area DateJuly 198 A
fact, the outstanding example of the Prairie form         . Relationship to Site: Moved Date or Original Site *(	form in Ennis. Hor ite *(describe) <u>in a r</u> t. <u>Hardy-Heck-Moore</u> PHOTO DAT *×5s Negs R DRWR ROLL FRME 10 2A	izontal lines esidential area DateJuly 198 A
Relationship to Site:       Moved       Dateor Original Site	ite *(describe) <u>in a r</u> t. <u>Hardy-Heck-Moore</u> PHOTO DAT *×5s Negs R DRWR ROLL FRME 10 2A	esidential area DateJuly 198 A
TAX ROLL, CITY DIRECTORY, SANBORN MAR Recorder       Har         DESIGNATIONS       DESIGNATIONS         RIS No.       Old THC Code       B&W 4×5s         RTHL       HABS (no.)       TEX       35mm Negs         YEAR       DRV       YEAR       DRV         Individual       Historic District       YEAR       DRV         Thematic       Multiple-Resource       Image: NR File Name       Image: NR File Name       Image: NR File Name         er       CONTINUATION PAGE       CONTINUATION PAGE       5. USGS Quad No.       Image: NR File Name         County       ELLIS       S. USGS Quad No.       UTM Pt.       14/7	Hardy-Heck-Moore PHOTO DAT X×5s Negs R DRWR ROLL FRME 10 2A	A
DESIGNATIONS  RIS NoOld THC CodeB&W 4×5s35mm Negs THL HABS (no.) TEX35mm Negs YEAR DRV YEAR DRV YEAR DRV YEAR DRV YEAR DRV YEAR DRV Thematic Multiple-Resource NR File Name	PHOTO DAT Negs R DRWR ROLL FRME	A
RIS NoOld THC CodeB&W 4×5s35mm Negs   RTHL HABS (no.) TEX35mm Negs YEAR DRV YEAR DRV YEAR DRV YEAR DRV YEAR DRV YEAR DRV YEAR DRV VEAR DRV VEA	Negs R DRWR ROLL FRME	
RTHL HABS (no.) TEX 35mm Negs   Individual Historic District YEAR DRV   Thematic Multiple-Resource Individual   NR File Name CONTINUATION PAGE   CONTINUATION PAGE   TEXAS HISTORIC SITES INVENTORY FORM – TEXAS HISTORIC   County ELLIS   City/Rural ENNIS	Negs R DRWR ROLL FRME	Slides 4
Individual Historic District     Thematic Multiple-Resource     NR File Name     CONTINUATION PAGE     TEXAS HISTORIC SITES INVENTORY FORM – TEXAS HISTOR     County ELLIS     City/Rural ENNIS     ENIS	R DRWR ROLL FRME	
CONTINUATION PAGE  TEXAS HISTORIC SITES INVENTORY FORM – TEXAS HISTOR  County <u>ELLIS</u> City/Rural <u>ENNIS</u>	10 2A	
NR File Name CONTINUATION PAGE CONTINUATION PAGE TEXAS HISTORIC SITES INVENTORY FORM – TEXAS HISTORI County <u>ELLIS</u> City/Rural <u>ENNIS</u> <u>ELL</u> 5. USGS Quad No UTM Pt14/7		ROLL FRM
CONTINUATION PAGE  TEXAS HISTORIC SITES INVENTORY FORM – TEXAS HISTOR  County ELLIS City/Rural_ENNIS City/Ru	64 2	
CONTINUATION PAGE TEXAS HISTORIC SITES INVENTORY FORM – TEXAS HISTOR County <u>ELLIS</u> City/Rural ENNIS EN UTM Pt. 14/7		to 64 4
TEXAS HISTORIC SITES INVENTORY FORM — TEXAS HISTOR         County       ELL       5. USGS Quad No.         City/Rural       ENNIS       EN       UTM Pt.       14/7		to
County ELLIS ELL 5. USGS Quad No City/Rural ENNIS EN UTM Pt14/7		No. <u>2</u> of
City/Rural ENNIS EN UTM Pt. 14/7	HISTORICAL COMMISSIC	N (rev.8-82)
City/Rural ENNIS EN UTM Pt. 14/7		
		Site No723
NameJoe Novy House Acreageless	less than one acre	

Significance continued: visually shorten the boxlike massing, typical of regional Prairie-influenced designs. It was the residence of Joe Novy, a grocer in Ennis, and Novy's descendants retain ownership.

Expires

OMB NO.	1024-0018
Evoires	10-31-87

### National Register of Historic Places Inventory—Nomination Form

received date entered

For NPS use only

Continuation sheet	Item number all	Page 7
TEXAS HISTORIC SITES INVENTORY	FORM-TEXAS HISTORICAL COMMIS	SION (rev 8-82)
1. County _ELLISELL		
City/Rural_ENNIS_EN	UTM Sector 723-3579	Sile No
2 Name		Est 1900
2. NameA04_ECROCKETT	7 Architect/Builder Unknown	Est
	Contractor	
3. Owner Dale McAdams, Estate		
Address 1409 Nichols, Ennis TX 75119	9 Original Use residential	
4. Block/Lot OTS/Blk 184/Lot 4	Present Use residential	
0.Description	ame dwelling w/ weatherboard	siding: gable
roof w/ composition shingles; woo	od sash double-hung windows w	/ 2/2 linhts:
single-door primary entrance; thr	ree-bay porch w/ bin roof on	F. elev.: turned
wood posts; large pediment breaks	through the center bay faca	ie roof line to
1. Present Condition fair		
2. Significance	urviving two-room, or hall-na	arlor, nlan
dwelling in Ennis. This single-c		
traditional form, but most of its	nrininal fabric remains in r	lace.
3. Relationship to Site: Moved Date		
northeast of the CBD.		
	15. Informant	
TAX ROLL, CITY DIRECTORY, SANBORN	Man Becorder Hardy-Heck-Moor	TE Date July 1985
		Date
DESIGNATIONS	PHOTO	DATA
RIS NoOld THC Code	B&W 4×5s	Slides 4
RTHL HABS (no.) TEX	35mm Negs	
Ri Individual I Historic District	YEAR DRWR ROLL FR	ME ROLL FRME
Thematic Multiple-Resource		17 to
NR File Name		B to 46 19
er		to
CONTINUATÌ	ON PAGE	No. <u>2</u> of
TEXAS HISTORIC SITES INVENTORY	FORM - TEXAS HISTORICAL COMMIS	SION (rev.8-82)
. County ELLIS ELL		Site No 445
City/Rural_ENNISEN		

Description continued: Visually dominate the structure. Imbricated shingles in the gable end and turned-wood posts embellish this traditional plan dwelling.

### National Register of Historic Places Inventory—Nomination Form

received date entered

For NPS use only

Continuation sheet	Item number all.	Page 8
TEXAS HISTORIC SITES INVENTORY F	ORM — TEXAS HISTORICAL COMMIS	SION (rev.8-82)
1. County ELLIS ELL	5. USGS Quad No	
City/Rural_ENEN	UTM Sector 723-3579	
2. Name	6. Date: Factual	Est1900:1910
2.Name Address 508 N DALLAS	_ 7. Architect/Builder <u>Unknown</u>	
A-d T Milli	Contractor	
3.Owner <u>Andrew J. Miller</u> Address <u>508 N. Dallas, 75119</u>	_ 8.Style/Typemooified L-plan	
Address Datras, 75117 4.Block/Lot OTS/Blk 15/ Lots N 1/2 of 6,7	9. Original Use residential	
0_DescriptionModified_L-plan; one-story f	rame dwelling w/ two-story t	CNOP! WESTBER-
board and drop siding; hip roof w/		
double-hung windows w/ 1/1 lights;	single-door primary entrance	e w/ transom:
five-bay porch w/ shed roof wraps		
I. Present Condition		
2. Significance ARCHICTECTURE: One of the	e best remaining local permu	itations of a
modified L-plan dwelling, one of t	he most common regional plar	types. The
unusually massed form is reminisce	nt of Victorian-era house de	signs.
B. Relationship to Site: Moved Date	or Original Site (describe)in a	residential area
north of the CBD.		
A. Bibliography	15. Informant	
TAX ROLL, CITY DIRECTORY, SANBORN I	MANG, Recorder <u>Hardy-Heck-Noor</u>	e Date July 1985
DESIGNATIONS	PHOTO	DATA
RIS NoOld THC Code	B&W 4×5s	Slides1
🗌 RTHL 🔄 HABS (no.) TEX		
E Individual Historic District	YEAR DRWR ROLL FRI	
Thematic Multiple-Resource		19 to
NR File Name	59 1	6 to 59 18
ner		to
	N PAGE	No2 of
CONTINUATIO		
TEXAS HISTORIC SITES INVENTORY F		SION (rev.8-82)
TEXAS HISTORIC SITES INVENTORY F	ORM — TEXAS HISTORICAL COMMIS	, ,
TEXAS HISTORIC SITES INVENTORY F		Site No975

Significance continued: This was the home of Dr. T. W. White in the 1920s and 1930s.

### National Register of Historic Places Inventory—Nomination Form

received date entered

For NPS use only

	Item number all	Pa	age 9	
TEXAS HISTORIC SITES INVENTORY F		COMMISSION (rov 8	2.82)	
1. County _ELLIS ELL				2.4
City/Rural_ENNISEN	5. USGS Quad No. 3296-	Site	e No	01
2.NameI. R. Allen House	UTM Sector 723-3579			
	6. Date: Factual 1908	Est		
Address Address	7. Architect/Builder Fred			
3.Owner H. C. Rogers	8.Style/Type Neoclass	ntractor		
Address 107 N. Main, Ennis TX 75119	8. Style/ lype	stis]		
4.Block/Lot _see below	9. Original Use	staal		
D.Description <u>Two-story</u> frame dwelling w/ w	Present Use	tial	bloc w/	
windows w/ 1/1 lights; double-door				rch
w/ hip roof wraps around S. and E.				run
Present Condition	elev., fidted ionic	Lorumns, squar	20	
2. SignificanceARCHITECTURE: The Allen Ho	use is a fine evampl	a of the Neorl	accical	-
	ate popularity in Fe	is during the	firet	
	ate popularity in en	tis curing the	TITSL	-+
3. Relationship to Site: Moved Date	_ or Original Site "(describe	) a reside	ntial a	rea
Bibliography E. Rogers to C. Burns 4/20/8		Viles Reserc		
TAX ROLL, CITY DIRECTORY, SANBORN M	AP Deceder Hardysta	V-Moore D.	. Jul	v 100
- THA ROLL, BITT BIRLETORT, SANDORN T	The Recorder	Dat	e	V 170.
DESIGNATIONS		PHOTO DATA		
RIS NoOld THC Code	$B\&W 4 \times 5s$	Slides	2	
RTHL HABS (no.) TEX				
Individual Historic District	YEAR DRWR RC	LL FRME	ROLL	FRME
Thematic Multiple-Resource	3	30 to		
NR File Name	5	8 to	59	12
ler		to		
			-	
CONTINUATION	I PAGE		No 2	_ of
			NU	
			NO	
TEXAS HISTORIC SITES INVENTORY FO	DRM — TEXAS HISTORICAL	COMMISSION (rev.8		
			-82)	
. County _ELLISELL	5. USGS Quad No. 3296-	242 Site	-82)	161
		242Site	-82)	

### **National Register of Historic Places Inventory**—Nomination Form

For NPS use only

OMB NO. 1024-0018

10-31-87

received

date entered

Continuation sheet	Item number	all	Page 10
TEXAS HISTORIC SITES INVENTORY F			NI (roy 9.92)
County ELLIS ELL ENNIS EN	5. USGS Quad No.	3296-242	Site No747
	UTM Sector 72	1565	
Name_Barkley-Floyd House	6. Date: Factual	1872	Est
Address 709 N DALLAS	7. Architect/Builder		E E Caraaat
		Contractor	B. F. Sargent
Owner Dwain & Teresa Culpepper	8. Style/Type	dified L-plan	
Address 709 N. Dallas, 75119 Block/Lot see below	_ 9. Original Use	residential	
Block/Lot see below	Present Use	residential	4.14
.Description Modified L-plan; two-story f	rame dwelling w	/ weatherboard	siding:
hip roof w/ gables w/ composition			
w/ 1/1 lights; single-door primar			
hip roof wraps around front-projec	ting wing w/ tu	rned wood posts	5
Present Condition			
Significance ARCHITECTURE: An outstand	ing and one of	the few remaini	ng unaltered
local examples of a two-story modi			
dant plan type. Jig-sawn and turn			
Relationship to Site: Moved Date	or Original Site	(describe) <u>in a r</u>	esidential area
Bibliography RTHL application	15. Informant Dwa	in & Teresa Cul	pepper
TAX ROLL, CITY DIRECTORY, SANBORN	MAI6. Recorder Ha	rdy-Heck-Moore	DateJuly 1985
DESIGNATIONS		PHOTO DA	TA
RIS NoOld THC Code	B&W 4×5s_		Slides6
RTHL HABS (no.) TEX			
: Individual Historic District	YEAR DF	RWR ROLL FRME	
Thematic  Multiple-Resource		4 36	to
NR File Name		59 35	to
		60 2	to 60 3
CONTINUATIO	N PAGE		No. <u>2</u> of
TEXAS HISTORIC SITES INVENTORY F	ODM TEXAS HIST		NN (rov 8-82)
		official commodie	511 (101.0 02)
County ELLIS ELL	T LISCE Ound No.	3296-242	Site No 947
City/Rural_ENNIS_EN	5. USGS Quad NU.	722940/3579560	
Name Barkley-Floyd House		is than one acre	
NameName	_ Acreage	5 than one dere	-
Description continued: squared wo	od bolueterer i	in-rown brocket	te: interior
brick chimneys w/ corbeled caps.	ou parastersį j	iy sami bracket	.at incertor
brick chimneys w/ corbered caps,			
			4
Significance continued: intact on Constructed by local builder B E			
1006FFUCTOD BV 10531 BU1106F K H	Sardont in 1897		

Constructed by local builder B.F. Sargent in 1892 for H.P. Barkley, and yardmaster for the H.&T.C. Railroad, the structure was purchased in 1905 by T.W. Floyd, an insurance & real estate salesman who later opened Floyd's Variety Store. It was owned later by Ida McCanless, widow of Hix McCanless. Block/Lot: UTS/Div 20-4/ E B5x100 FT TR of P.

### Expires

### National Register of Historic Places Inventory—Nomination Form

date entered

Continuation sheet	Item number all	Page 11
TEXAS HISTORIC SITES INVENTORY	FORM TEXAS HISTORICAL COMMISSIO	DN (rev.8-82)
1 County ELLIS ELL		
City/Rural_ENNIS_EN	UTM Sector 723-3578	
		Est 1895
77.7 F F 1 1 1 1 1	7. Architect/Builder	
	Contractor	
3.OwnerW. L. Walker	8. Style/Type L-plan	
4. Block/Lot 28 17102 10	Present Use	
10. Description L-plan; one-story trame dwe	iling; w/ weatherboard siding;	
w/ wood shingles; wood sash, doub.	le-hung windows w/ 2/2 lights;	single-door
primary entrance; two-bay porch w		
turned wood posts; jig-sawn bracke	ets. Typical of traditional L-	-plan types, the
11. Present Conditionfair		
12. SignificanceARCHITECTURE: This house :	is one of the few local intact	versions of the
most common of regional plan type	s, the L-plan. Though built in	n great number
and variety in Ennis through the s	second decade of the twentieth	century, most
13. Relationship to Site: Moved Date south of the CBD.		
14. Bibliography	15. Informant MAN6. RecorderHardy-Heck-Moore	DateJuly 1985
DESIGNATIONS	Photo da	
NRIS NoOId THC Code	B&W 4×5s	Slides 2
RTHL HABS (no.) TEX		
R: Individual Historic District	YEAR DRWR ROLL FRME	ROLL FRME
Thematic  Thema	22 22	
NR File Name	50 4	to 50 5
Other		to
		-
CONTINUATIO	IN PAGE	No. <u>2</u> of
TEXAS HISTORIC SITES INVENTORY	FORM—TEXAS HISTORICAL COMMISSIO	DN (rev.8-82)
1. CountyELLISELL	7796-741	Site No 1013
City/Rural ENNIS	5. USGS Quad No. 3296-241 UTM Pt. 14/723860/3578340	Site No1013
2. Name	Acreageless than one acre	
Description continued: simple mass		porch trim &
imbricated shingles in the gable e	≥nď.	
Significance continued: local exa	amples bave been destroyed or r	ropeidoeshly

Significance continued: examples have been destroyed or considerably TOCAT altered.

For NPS use only received

### National Register of Historic Places Inventory—Nomination Form

received

For NPS use only

date entered

Continuation sheet	Item number all	<b>Page</b> 12
TEXAS HISTORIC SITES INVENTORY F	ORM – TEXAS HISTORICAL COMMIS	SION (rev.8-82)
1. County ELLIS ELL	5. USGS Quad No. 3296-242	Site No 164
City/Rural_ENNIS_EN	UTM Sector 723-3579	
		Ect 1895
2. Name Address106E_DENTON	Z Architect/Ruilder UDKDOWD	L3t,
Address		
3.Owner <u>George F. Benson</u> Address <u>106 E. Denton, 75119</u> 4.Block/Lot <u>OTS/Div 1-1/Tract B</u>	Original MagEsidential	
Address BIS/Div 1-1/Tract B		
0.Description L-plan; one-story frame dwel	ling w/ weatherboard siding:	nable roof w/
composition shingles & box eaves;		
two single-door entrances; two-bay		
wing w/ turned wood posts; jigsawn	brackets Impricated shind	les in gable end:
I. Present Conditionfair	Drackets. Imbridated Shing	TES IN GADIE ENU,
2. Significance	ine example of a medact incl	an dwalling a
house type utilized often in Ennis		
house retains most of its original		
3. Relationship to Site: Moved Date northwest of the CBD.	or Original Site (describe)	resivential drea
4. Bibliography	15 Informant	
TAX ROLL, CITY DIRECTORY, SANBORN	MAG. Recorder Hardy-Heck-Moor	e Date July 198
DESIGNATIONS	PHOTO	
IRIS NoOld THC Code	B&W 4×55	Slides 4
RTHL HABS (no.) TEX	35mm Negs	
R: Individual II Historic District	YEAR DRWR ROLL FRM	ME ROLL FRM
Thematic  Thema		1 to
NR File Name		3 to 57 17
		to
CONTINUATIO	N PAGE	No. <u>2</u> of
TEXAS HISTORIC SITES INVENTORY F	ORM-TEXAS HISTORICAL COMMIS	SION (rev.8-82)
1. County ELLIS	5. USGS Quad No	Site No 164
City/Rural_ENNISEN	UTM Pt. 14/723240/357958	Ú
2. Name	Acreageless than one ac	re
Description continued: simple por	ch frieze.	
beber iperbil denethaedi simpre por		
Significance continued: the disti	noviching turned posts and p	orch embellich-

### National Register of Historic Places Inventory—Nomination Form

For NPS use only received date entered

Continuation sheet	Item number all	<b>Page</b> 13
TEYAS HISTOPIC SITES INVE	NTORY FORM - TEXAS HISTORICAL COMMISSI	ON (rov 9 PD)
1. CountyELLIS		
City/Rural_ENNIS	ELL 5. USGS Quad No. 3296-242 EN UTM Sector 722-3579	Site No157
2. Name Moore House		
	6.Date: Factual <u>1904-05</u> 7.Architect/Builder <u>Unknown</u>	Est
Address	7. Architect/Builder Contractor	
3.Owner John W. Payne	8. Style/Type Neoclassical Rev	ival
Address Same	9. Original Useidential	
4. Block/Lot OTS/Div. 19-2/105x135 FT	TTR of 6 Present Useresidential	
O Description Two-story frame dwelli	ing; w/ 117/121 siding; hip roof w/	qables w/
	ale consoles; wood sash, double-hun	
	entrance w/ transom & sidelights; p	
	jecting wing w/ fluted Doric columns	
1. Present Condition excellent		
2. SignificanceARCHITECTURE: Asymme	etrical massing and unusual applicat	ion of details
distinguish this dwelling as	s an outstanding local interpretatio	n of Neoclassi-
cal Revival architecture. T	The huge paired consoles at the sout	hwest corner
3. Relationship to Site: Moved Date	or Original Site (describe) a	residential area
northwest of the CBD; locate	ed on a large corner lot.	
4. Bibliography	15. Informant John W. Payne	
TAX ROLL, CITY DIRECTORY, SA	ANBORN MAG. Recorder Hardy-Heck-Moore	DateJuly 1985
DESIGNATIONS	PHOTO DA	<b>АТА</b>
IRIS NoOld THC Code	B&W 4×5s 2-1975	Slides 6
RTHL HABS (no.) TE	EX 35mm Negs	
R: Individual Historic District	YEAR DRWR ROLL FRME	ROLL FRME
Thematic     Multiple-Resource	3 25	to 3 26
NR File Name	59 3	to 59 7
her		to
CONT	INUATION PAGE	No of
TEXAS HISTORIC SITES INVER	NTORY FORM—TEXAS HISTORICAL COMMISSI	ON (rev.8-82)
1. CountyELLIS		Site No157
City/Rural_ENNIS	ENUTM Pt14/722820/3579320	
2.NameMoore House	Acreageless than one acr	e
Des la la companya de		
Vescription continued: wood	balusters; interior brick chimneys (	w/ corbeled
	ures include fluted Doric columns of	
perestals that rise two stor	ies at entry bay. Fluted one-story	ionic columns
Support first-story porch.	Center bay is emphasized by hipped (	dormer,
root-line balustrade w/ urns	, garlands which decorate the porch	trieze &
yrouping of modiliions which	support the porch overhang.	

Significance continued: off-center entry, paired giant order fluted columns set on the bias and the house's siting on a large lot contribute to the structure's impressive appearance. It was the home for many years of the Captain H.T. Moore family.

### National Register of Historic Places Inventory—Nomination Form

For NPS use only received date entered

Continuation sheet	Item number all	Page 14
TEXAS HISTORIC SITES INVENTORY F	ORM-TEXAS HISTORICAL COMMIS	SION (rev 8-82)
1. County ELLIS ELL	5. USGS Quad No	
City/Rural_ENNISEN	UTM Sector	
2.Name_ John M. Weekley House		
Address 510 W DENTON	7. Architect/Builder	Lot
	Contractor	
3.Owner Donald E. Howard	8. Style/TypeBungalow influ	ence
Address 510 W. Denton, Ennis TX 75119	9 Original Use residential	
4. Block/Lot 0T5/Div. 18-5/Lot s. 100 of 3	Present Use residential	
10 Description One-story frame structure with	th pyramidal roof that is b	roken by a
hip dormer. Front veranda extends		
by paired piers. Porte-cochere at	side.	
11. Present ConditionGood		
12. Significance ARCHITECTURE: A noteworthy		
Foursquare. Pyramidial roof and ve		
horizontalality. Former home of J.		
13. Relationship to Site: Moved Date	_or Original Site (describe) _pro	minently sited on
<u>a corner lot in older residential (</u>	neighborhood.	
14. Bibliography Ennis City Directories 1921.		
1925, 1931.	_ 16. Recorder Peter Flagg Ma	xson_Date_July 1986
DESIGNATIONS	PHOTO	DATA
NRIS NoOld THC Code		Slides1
RTHL HABS (no.) TEX	35mm Negs YEAR DRWR ROLL FF	RME ROLL FRME
R: Individual Historic District		23 to
Thematic Multiple-Resource		34 to 58 35
NR File Name		to 00
CONTINUATION	N PAGE	No. <u>2</u> of <u>2</u>
TEXAS HISTORIC SITES INVENTORY F	ORM - TEXAS HISTORICAL COMMIS	SION (rev.8-82)
1. County ELLIS ELL	5. USGS Quad No. 3296-242	Site No155
City/Rural_ENNISEN	UTM Pt. 14/722700/35792	40
2.Name_ John M. Weekley House	Acreage less than one a	Cre

OMB NO. 1024-0018 Expires 10-31-87

Significance continued: Publishing Co., and his wife Bertha.

### **National Register of Historic Places Inventory**—Nomination Form

received date entered

For NPS use only

Continuation sheet	Item number all	<b>Page</b> 15
TEXAS HISTORIC SITES INVENTORY FO	ORM — TEXAS HISTORICAL COMMIS	SION (rev.8-82)
. County ELLIS ELL	5. USGS Quad No. 3296-242	
City/Rural_ENNISEN	UTM Sector 722-3579	
NameMatthews-Templeton_House	6. Date: Factual 1918	Est.
Address 606 W DENTON	7. Architect/Builder Hix McCanle	255
	Contractor	
.OwnerGlaspy	8. Style/Type <u>bungalow</u>	
	9 Original Use <u>residential</u>	
Block/Lot see below		
Description Bungalow plan; two-story fram		
w/ composition shinoles and exposed		
windows w/ 1/1 lights; three-bay po piers; exterior brick chimneys. En		
Present Conditionexcellent	itry flanked by pilasters.	Secondary entry
Significance ARCHITECTURE: An excellent	evample of the two-story b	uppalow form that
local architect Hix McCanless was a		
details are incorporated into an im		
Relationship to Site: Moved Date		
northwest of the CBD.		
Bibliography	15. Informant <u>Sugar Glaspy</u>	
TAX ROLL, CITY DIRECTORY, SANBORN M	146. Recorder <u>Hardy-Heck-Moor</u>	<u>re</u> Date July 1985
DESIGNATIONS	PHOTO	DATA
RIS NoOId THC Code	B&W 4×5s	Slides1
RTHL HABS (no.) TEX		
Individual Historic District	YEAR DRWR ROLL FR	ME ROLL FRME
Thematic Multiple-Resource		21 to
NR File Name	58 3	30 to <u>58 32</u>
er		to
CONTINUATION	LACE	No2_ of
CONTINUATION	FAGE	
TEXAS HISTORIC SITES INVENTORY FO	DRM - TEXAS HISTORICAL COMMIS	SION (rev.8-82)
County ELLIS	5. USGS Quad No. 3296-242	Site No153
City/Rural ENNIS EN	UTM Pt14/722600/357918	She No
Name Matthews-Templeton House	Acreage less than one ac	
	Acreage	
Description continued: recessed at	SE elev. Window screens ty	ypical bungalow
feature. Two-story version of bung		-
shingles embellish tympanum.		
Significance continued: topped by a	set-back second story, a M	1cCanless trade-
arguittedhee ebheinkeet teppes of a		

sold it W.R. & Metca Templeton in 1924. He was a banker and cotton buyer. In 1948 Garner Dunkerly, Jr., of the Ennis Tag & Printing Co., bought the house. Block/Lot: OTS/Div.18-2/146x350 FT. TR. of E.

OMB NO. 1024-0018 10-31-87

Expires

### National Register of Historic Places Inventory-Nomination Form

For NPS use only received date entered

I. County ELLIS ELL City/Rural ENNIS EN 2. Name E. T. Boren House	FORM — TEXAS HISTORICAL COMMISSI 5. USGS Quad No. 3296-242 UTM Sector 722-3579 6. Date: Factual	
I. County ELLIS ELL City/Rural ENNIS EN 2. Name E. T. Boren House	5. USGS Quad No. <u>3296-242</u> UTM Sector 722-3579	
City/RuralENNISEN_ 2.NameE. T. Boren House	UTM Sector_ 722-3579	
2.NameE. T. Boren House Address616 W DENTON	6 Date: Factual	
Address <u>616 W DENTON</u>		Est1887
	7. Architect/Builder Unknown	
	Contractor	
3. Owner Dr. William E. Boren & Miss Na	anc 8. Style/Type <u>1-nouse</u>	
Address Boren, 616 W. Denton, Ennis 4.Block/Lot OTS/Div. 18-2/S 100 FT TR of	9. Original Use	
Description Center hall, one room deep;	two-story frame dwelling: w/	weatherboard
siding; gable roof w/ composition		
w/ 1/1 lights; single-door primary		
bay porch w/ hip roof across S. el		
Present Conditiongood; rear of house reb		
.Significance ARCHITECTURE: A rare surv		
common for rural homesteads in the		
tions to the center bay and porch		
. Relationship to Site: Moved Date	or Original Site (describe) in a	residential area
northwest of the CBD.		
Bibliography <u>1892 ELLIS COUNTY HISTORY</u> , TAX ROLL, CITY DIRECTORY, SANBORN	15. Informant	D.t. 1010 1005
THE ROLL, CITT DIRECTORT, DRABONA	THE RECORDER HER HOUSE	
DESIGNATIONS	PHOTO DA	TA
RIS NoOId THC Code	B&W 4×5s	Slides 2
	35mm Negs	
Individual 🗌 Historic District	YEAR DRWR ROLL FRME	
Thematic Multiple-Resource	3 19	-
NR File Name	58 27	
er		to
CONTINUATIO	N PAGE	No. <u>2</u> of
TEXAS HISTORIC SITES INVENTORY F	FORM — TEXAS HISTORICAL COMMISSI	ON (rev.8-82)
County ELLIS	5. USGS Quad No. 3296-242	Site No. 151
City/Rural_ENNISEN	UTM Pt. 14/722560/3579160	Sile NO 101
Name E. T. Boren House	Acreageless than one acr	8
Description continued: brick chimn	eys; five-bay organization ty	pical for
construction date.		
Significance continued: Prominent	1	

## National Register of Historic Places Inventory—Nomination Form

For NPS use only received date entered

Continuation sheet	Item number all	Page 17
TEXAS HISTORIC SITES INVENTORY	FORM-TEXAS HISTORICAL COMMISSIO	DN (rev.8-82)
1. County ELLIS ELL	5. USGS Quad No. <u>3296-242</u>	Site No357
2.Nameld_City_Mills Address121_E_ENNIS(also_108_E. Brown	6. Date: Factual <u>1917</u> 7. Architect/Builder <u>Unknown</u>	Est
(also 108 E. Brown 3.OwnerMildred J. Burden		
Address P.U. Box 75119	9 Original Lice Industrial/COM	nercial
4.Block/LotOTS/Blk_39/Lots_14-19	Present Use commercial	
O.Description <u>Une-story</u> , corrugated-clad,	wood-frame commercial/warehous	se structure
w/ two, gable-roofed, 3-story, squ		
roof; wooden facade has stepped pa		
commercial building w/ parapet sur	rrounding flat roof (108 E. Bro	; (nwc
1. Present Condition		
2. SignificanceCOMMERCE: Frame structure		
supply store, was incorporated int	to the operation of the City Mi	ills Co. some-
time after 1927. Grain elevators,		
3. Relationship to Site: Moved Date area on the eastern edge of the CE	or Original Site (describe) a n	nostly commercial
area on the eastern edge of the CE	3D; located on a major east-wes	st thoroughfare.
4. Bibliography <u>Tax Rolls</u> , City Directories	15. Informant	
Sanborn Naps	16. Recorder Hardy-Heck-Moore	Date 1985
DESIGNATIONS	Photo da	TA
RIS NoOld THC Code	B&W 4×5s	Slides 4
RTHL HABS (no.) TEX	35mm Negs	
R: Individual Historic District	YEAR DRWR ROLL FRME	ROLL FRME
Thematic Multiple-Resource	24 20	to 24 21
NR File Name	43 11	to 43 15
ner		to
CONTINUATIO	DN PAGE	No of
TEXAS HISTORIC SITES INVENTORY F	FORM—TEXAS HISTORICAL COMMISSIO	DN (rev.8-82)
	5. USGS Quad No. 3296-242	Site No 357
L County ELLIS ELL	14/257500/7520100	
County ELLIS ELL City/Rural ENNIS EN 2. Name Old City Mills	UTM Pt. <u>14/723520/3579100</u> Acreage less than one acre	

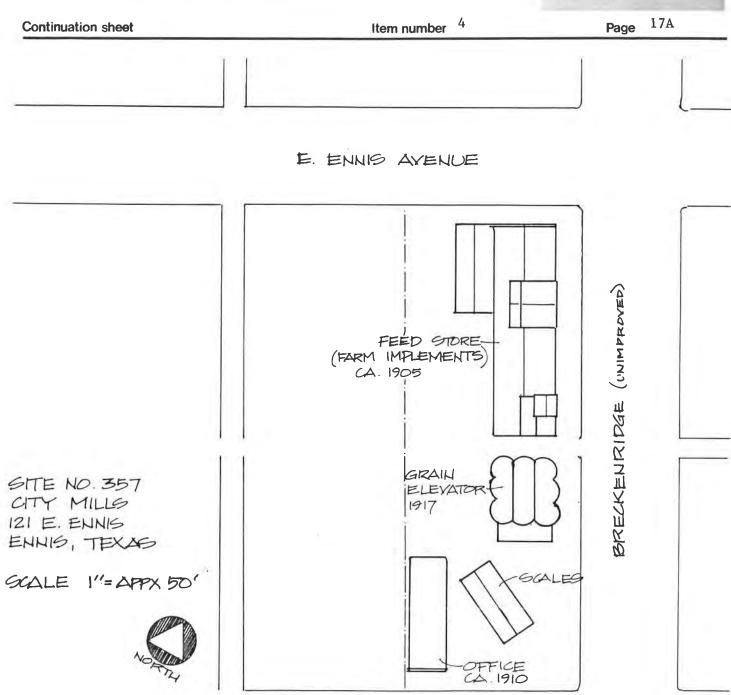
C.P. Clark remain.



## National Register of Historic Places Inventory—Nomination Form

For NPS use only received

date entered



#### E. BROWN

## **National Register of Historic Places Inventory**—Nomination Form

For NPS use only received date entered

Continuation sheet		Item number	<u>, , , , , , , , , , , , , , , , , , , </u>		Pag	Je	18
TEXAS HISTORIC SITES INVEN	TORY FORM	- TEXAS HISTOR	RICAL COM	MISSION	V (rev.8-8	32)	
1. CountyELLIS	ELL 5.L	JSGS Quad No.	3296-242		Site	No.	338
City/Rural ENNIS	EN	JTM Sector 724	-3579				
2 Name	6.0	Date: Factual			Est.	j	905
AddressB02_E_ENNIS	7.4	Architect/Builder	Unknown			1.0	
			Contra	ctor			
3.Owner James Jordan Address 604 Cooper, Ennis, Texas	8.5	Style/Type					
Address 604 Cooper, Ennis, Texas	75119 9.0	Driginal Use r	esidenti	al			
4.Block/Lot	d 32 – F	Present Use	esidenti	al			
0.Description One-story frame dwelli	ng w/ cente	er passage, '	two room	s deep;			
board siding; bellcast hip r	oof w/ com	position shi	ngles an	d box e	eaves;	WOO	od -
sash, double-hung windows w/	1/1 lights	s; single-do	or prima	ry entr	ance w	N /	
transom and sidelights; 5-ba	y porch w/	flat roof a	cross S.	elev.;	flut	ed I	)oric
1. Present ConditionGood							
2. Significance ARCHITECTURE: A unit	que and wel	il-executed (	example	of the	synthe	esie	of
Neoclassical Revival details	and a mode	est one-stor	v vernac	ular ho	ouse f	orm.	
3. Relationship to Site: Moved Date commercial area east of the	or C CBD; locate	Driginal Site (d ed on major	describe) east-wes	in a mi t thorc	xed re bughfan	esio re.	entia
commercial area east of the	CBD; locate DS 15.1	ed on major nformant	east-wes	t thore	bughfai	re.	
commercial area east of the 4. Bibliography <u>Tax Rolls</u> , Sanborn Ma	CBD; locate DS 15.1	ed on major nformant	east-wes iy-Heck-i	t thore	Date	re.	
<u>commercial area east of the</u> 4. Bibliography <u>Tax Rolls, Sanborn Ma</u> <u>City Directories</u> DESIGNATIONS	CBD; locate DS 15.1 16.F	ed on major nformant RecorderHar (	east-wes Jy-Heck- PH	t thore Moore IOTO DATA	Date	J	
<u>commercial area east of the</u> 4. Bibliography <u>Tax Rolls, Sanborn Ma</u> <u>City Directories</u> DESIGNATIONS IRIS NoOld THC Code	CBD; locate DS15.1 16.F	ed on major nformant RecorderHarn B&W 4×5s	east-wes Jy-Heck- PH	t thore Moore IOTO DATA	Date	J	
<u>commercial area east of the</u> 4. Bibliography <u>Tax Rolls, Sanborn Mar</u> <u>City Directories</u> DESIGNATIONS IRIS NoOld THC Code <u>RIS NoOld THC Code_</u> <u>City RTHL</u> HABS (no.) TE	CBD; locate DS15.1 16.F	ed on major nformant Recorder <u>Harr</u> B&W 4×5s 35mm Negs	east-wes Jy-Heck- PH	t thore Moore AOTO DATA	Date	1 1 1	
<u>commercial area east of the</u> 4. Bibliography <u>Tax Rolls, Sanborn Mar</u> <u>City Directories</u> DESIGNATIONS IRIS NoOld THC Code <u>RIS NoOld THC Code_</u> <u>City RTHL</u> HABS (no.) TE	CBD; locate DS15.1 16.F	ed on major nformant Recorder <u>Harr</u> B&W 4×5s 35mm Negs	east-wes Jy-Heck- P⊢	t thore Moore AOTO DATA	Date	1 1 1	uly 1
<u>commercial area east of the</u> 4. Bibliography <u>Tax Rolls, Sanborn May</u> <u>City Directories</u> DESIGNATIONS RIS No, <u>Old THC Code</u> RTHL HABS (no.) TE 3: Individual Historic District Thematic Multiple-Resource	CBD; locat( <u>05</u> 15.11 16.F	ed on major nformant Recorder <u>Harr</u> B&W 4×5s 35mm Negs	east-wes Jy-Heck- P⊢ /R ROLL 20	t thore Moore IOTO DATA	Dughian Date Slides	4 RC	uly 1
<u>commercial area east of the</u> 4. Bibliography <u>Tax Rolls, Sanborn May</u> <u>City Directories</u> DESIGNATIONS RIS No. Old THC Code RTHL HABS (no.) TE R: Individual Historic District Thematic Multiple-Resource NR File Name	CBD; locat( <u>05</u> 15.11 16.F	ed on major nformant Recorder <u>Harr</u> B&W 4×5s 35mm Negs	east-wes dy-Heck- P⊢ /R_ROLL	t thore Moore HOTO DATA FRME	Dughian Date Slides to	4 RC	Uly 1
A Bibliography <u>Tax Rolls, Sanborn May</u> <u>City Directories</u> <u>DESIGNATIONS</u> URIS NoOld THC Code RTHL HABS (no.) TEX R: Individual Historic District Thematic Multiple-Resource NR File Name	CBD; locat( <u>05</u> 15.11 16.F	ed on major nformant Recorder <u>Harr</u> B&W 4×5s 35mm Negs	east-wes Jy-Heck- P⊢ /R ROLL 20	t thore Moore HOTO DATA FRME	Dughfa Date Date Slides to to	4 RC	Uly 1
<u>commercial area east of the</u> 4. Bibliography <u>Tax Rolls, Sanborn Ma</u> <u>City Directories</u> DESIGNATIONS IRIS NoOld THC Code RTHL HABS (no.) TE) R: Individual Historic District Thematic Multiple-Resource NR File Name her	CBD; locat( <u>05</u> 15.1) 16.F (	ed on major nformant RecorderHar B&W 4×5s 35mm Negs YEAR DRW	east-wes Jy-Heck- P⊢ /R ROLL 20	t thore Moore HOTO DATA FRME	Dugh f and Date Date Slides to to to	4 80 56	DLL FF
<u>commercial area east of the</u> 4. Bibliography <u>Tax Rolls, Sanborn Ma</u> <u>City Directories</u> DESIGNATIONS RIS NoOld THC Code RIS NoOld THC Code NR File Name NR File Name NR File Name	CBD; locat( <u>05</u> 15.11 16.F	ed on major nformant RecorderHar B&W 4×5s 35mm Negs YEAR DRW	east-wes Jy-Heck- P⊢ /R ROLL 20	t thore Moore HOTO DATA FRME	Dugh f and Date Date Slides to to to	4 80 56	Uly 1
<u>commercial area east of the</u> 4. Bibliography <u>Tax Rolls, Sanborn Mar</u> <u>City Directories</u> DESIGNATIONS IRIS NoOld THC Code RTHL HABS (no.) TE) R: Individual Historic District Thematic Multiple-Resource NR File Name her	CBD;         locate           DS         15. In           DS         16. F           (	ed on major nformant Recorder Harn B&W 4×5s 35mm Negs YEAR DRW	east-wes Jy-Heck- P⊢ /R ROLL 20 56	t thore Moore HOTO DATA FRME 10 29	Date Date Slides to to to N	4 RC 56	DLL FF
<u>commercial area east of the</u> 4. Bibliography <u>Tax Rolls, Sanborn Ma</u> <u>City Directories</u> DESIGNATIONS JRIS NoOld THC Code RTHL HABS (no.) TE) R: Individual Historic District Thematic Multiple-Resource NR File Name her	CBD;         locate           DS         15. In           DS         16. F           (	ed on major nformant Recorder Harn B&W 4×5s 35mm Negs YEAR DRW	east-wes Jy-Heck- P⊢ /R ROLL 20 56	t thore Moore HOTO DATA FRME 10 29	Date Date Slides to to to N	4 RC 56	DLL FF
<u>commercial area east of the</u> 4. Bibliography <u>Tax Rolls, Sanborn May</u> <u>City Directories</u> DESIGNATIONS IRIS NoOld THC Code RTHL HABS (no.) TEX R: Individual Historic District Thematic Multiple-Resource NR File Name her <u>TEXAS HISTORIC SITES INVEN</u>	CBD;         locat(           DS         15. II           DS         16. F           (	ed on major nformant Recorder <u>Har</u> B&W 4×5s 35mm Negs YEAR DRW E SE - TEXAS HISTOR	east-wes Jy-Heck- PH /R ROLL 20 56 RICAL COM	t thore Moore AOTO DATA FRME 10 29 MMISSION	Dugh f an Date Date Slides to to to N (rev.8-8	4 RC 56 82)	011 19
<u>commercial area east of the</u> 4. Bibliography <u>Tax Rolls, Sanborn May</u> <u>City Directories</u> DESIGNATIONS IRIS NoOld THC Code RTHL HABS (no.) TEX R: Individual Historic District Thematic Multiple-Resource NR File Name her <u>TEXAS HISTORIC SITES INVEN</u> 1. County <u>ELLIS</u>	CBD;         locate           15.         15.           16.         F           (	ed on major nformant Recorder <u>Har</u> B&W 4×5s 35mm Negs YEAR DRW E E TEXAS HISTOR JSGS Quad No	east-wes Jy-Heck- PH /R ROLL 20 56 SICAL COM 3296-242	t thore Moore AOTO DATA FRME 10 29 MMISSION	Dugh f an Date Date Slides to to to N (rev.8-8	4 RC 56 82)	011 19
<u>commercial area east of the</u> 4. Bibliography <u>Tax Rolls, Sanborn Mar</u> <u>City Directories</u> DESIGNATIONS IRIS NoOld THC Code RTHL HABS (no.) TE) R: Individual Historic District Thematic Multiple-Resource NR File Name her	CBD;         locate           D5         15. II           D5         16. F           IO         16. F	ed on major nformant Recorder <u>Har</u> B&W 4×5s 35mm Negs YEAR DRW E SE - TEXAS HISTOR	east-wes dy-Heck- PH /R ROLL 20 56 RICAL CON 3296-242 24020/35	t thore Moore AOTO DATA FRME 10 29 MMISSION 79480	Dughfai Date Date Slides to to to N (rev.8-8	4 RC 5 ć 32) No	uly 1 0LL FF 2_of 33

Description continued: columns; hip-roofed dormer w/ wood shingle sheathing is placed centerally on south slope of roof; fluted pilasters flank entry and mark corners.

#### **United States Department of the Interior National Park Service**

## **National Register of Historic Places Inventory—Nomination Form**

received date entered

For NPS use only

Continuation sheet	Item number all Page 19
TEXAS HISTORIC SITES INVENTORY F	ORM — TEXAS HISTORICAL COMMISSION (rev.8-82)
1. CountyELLISELL	5. USGS Quad No. 3296-242 Site No. 316
City/Bural ENNIS EN	LITM Sector 723-3578
2 Name Raphael House	6. Date: Factual Est
Address 500 W ENNIS	7. Architect/Builder Unknown
	Contractor
3 Owner - Fannie Raphael, Est.	8 Style/Type Neoclassical Revival
Address Box 232, Ennis	_ 9.Original Useresidential
Address Box 232, Ennis 4.Block/Lot OT5/Blk 203/Lot 1.2,3	Present Use <u>vacant</u>
) Description iwo-story trame dwelling; w/	weatherboard siding and impricated
shingles; hip root w/ composition	shingles; wood sash double-hung windows
w/ 1/1 lights; single-door primary	entrance w/ transom and side-lights;
	S. elev.; fluted Ionic columns; consoles;
Present Condition	
Significance ARCHITECTURE: This well-e:	xecuted Neoclassical Revival style dwelling
best represents the regional intre	pretation of the style with its clarity
and balanced design, Jewish commu	nity leader Edmond Raphael (1865-1927),
3. Relationship to Site: Moved Date	or Original Site (describe)in a mostly commercial
area west of the CBD; located on t	he city's primary transportation route.
A. Bibliography	_ 15. Informant
TAY RULL. CITY DIRECTURY, SANBURN	MAR6. Recorder <u>Hardy-Heck-Moore</u> Date July 1985
DESIGNATIONS	PHOTO DATA
RIS No. Old THC Code	B&W 4×5s 1 - 1975 Slides 6
□ RTHL □ HABS (no.) TEX	
R: Individual I Historic Bistrict	YEAR DRWR ROLL FRME ROLL FRME
Thematic Multiple-Resource	14 2 to
NR File Name	39 1 to 39 7
ner	to
CONTINUATIO	N PAGE No2_ of
TEXAS HISTORIC SITES INVENTORY F	ORM — TEXAS HISTORICAL COMMISSION (rev.8-82)
	5. USGS Quad No. 3296-242 Site No. 316
I. County ELLIS ELL ENVIS EN	UTM Pt. <u>14/723000/3578840</u> Site No. <u>510</u>
City/Durol ENNLS	UMPt
2.NameRaphael House	Acreageless than one acre.

w/ Neoclassical Revival detail. Fluted Ionic columns extend full two-stories at the center bay and supported by brick pedestals; one-story fluted Ionic columns at the lower story; first story of front block partially sheathed w/ imbricated sningles; attic level of rear block sheathed w/ imbricated shingles. Single large hipped dormer projects through facade roofline. Prominently sited. Significance continued: who served as president of the First National Bank in the 1910s and 1920s, had this dwelling built for his family in about 1915. It remains in the family estate.

OMB NO. 1024-0018 10-31-87 Expires

## National Register of Historic Places Inventory—Nomination Form

For NPS use only received date entered

Continuation sheet	Item number	all	Page	20
TEXAS HISTORIC SITES INVENTOR	Y FORM - TEXAS HISTO	RICAL COMMISS	ION (rev.8-82)	
1. County ELLIS			Site No	761
City/Rural_ENNIS_EN	UTM Sector 722	-3578		
2.NameJames 5. Sanderson House	6 Date: Factual		Fst	1915
Address 201 N GAINES	7. Architect/Builder	Unknown	Lot	
3.Owner Mrs. Lamille McBrayer	8. Style/Type bun	galow		
Address <u>Same</u>	9. Original Use	esidential		
4.Block/Lot	of 3 Present Use	esidential		
10 Description Bungalow plan; one-story f				
gables w/ tile roof; wood sash,				
<pre>door primary entrance; two-bay p</pre>				iers
interior brick chimneys; carved	decorative bracket	s on eaves,		
11. Present Condition				
12. SignificanceARCHITECTURE: An intact,				
materials typical of earlier, mo				e roof
planes, porch proportions and de				
13. Relationship to Site: Moved Date	or Original Site	describe) <u>in a</u>	residentia	il area
northwest of the CBD.				
	15. Informant			1 1 4005
TAX ROLL, CITY DIRECTORY, SANBOR	<u>N M</u> HH6. Recorder <u>Har</u>	ay-Heck-Moor	e Date	201A 1482
DESIGNATIONS		PHOTO E	DATA	
NRIS NoOld THC Code	R&W 4 × 50		Slides 3	
RTHL HABS (no.) TEX			011000	
R: Individual Historic District		VR ROLL FRM	IE F	ROLL FRME
Thematic Multiple-Resource			4 to	
NR File Name		63 2.	4 to 6	3 27
ther			to 🗌	
CONTINUAT	TON PAGE		No	2 of
TEXAS HISTORIC SITES INVENTOR	FURM - TEXAS HISTU	RICAL COMMISS	5101N (rev.o-oz)	
1. County ELLIS		3296-242	Site No.	761
City/Rural_ENNISEN				
2.Name James S. Sanderson House	Acreageless	than one ac	re	
Description continued: typical b Terrace unroofed. Outbuildings: porch gable end.				
Significance continued: building	q. Sanderson was	listed in the	e 1925-26	

city directory as a farmer.

## National Register of Historic Places Inventory—Nomination Form

For NPS use only received date entered

Continuation sheet	Item number all Page 21	
TEXAS HISTORIC SITES INVENTORY F	FORM TEXAS HISTORICAL COMMISSION (rev.8-82)	
1. County ELLIS ELL	5. USGS Quad No. 3296-242 Site No. 781	
City/Rural_ENNISEN	UTM Sector 722-3578	
2.NameSharp_House Address208_N_GAINES	6. Date: Factual 1913 Est.	
Address 208 N GAINES	7. Architect/Builder G. W. Owens	
	Contractor	
3.Owner <u>Roy Shugart</u> Address 208 N. Gaines, 75119 4 Plock/lot 0TS/B1k 204/Lots 6.7, W 1/2 g	8.Style/TypeBungalow	
Address 208 N. Gaines, 75119	9.Original Useresidential	-
+ DIULNIUI $         -$		
).Description Bungalow plan; one-story fra	ame dwelling; 117/121 siding; gable roof	
w/ composition shingles, wood sash	n, double-hung windows, multiple sash over	
single sash; single-door primary e	entrance; one-bay porch w/ gable roof on W.	-
	ick chimney w/ corbeled cap; wide overhanging	
Present Condition good		-
2. Significance ARCHITELIURE: The Sharp H	House is a good local example of bungalow arch	11-
itecture, which was extremely popu	ular in Ennis during the 1910s & 1920s. The f this structure are more typical of the early	v
massing and exuberant detailing of	- this structure are more cypical of the early	2
a. Relationship to Site: Moved Date northwest of the CBD.	or Original Site *(describe) <u>in a residential area</u>	
4. Bibliography	15. Informant MAR6. RecorderHardy-Heck-MooreDateJuly 1	1985
DESIGNATIONS	PHOTO DATA	
	B&W d x 5s Slides 4	
RIS NoOld THC Code		
RTHL HABS (no.) TEX		FRME
R: Individual Historic District		
Thematic Multiple-Resource		23
NR File Name		
CONTINUATIO	DN PAGE No of	f
	FORM — TEXAS HISTORICAL COMMISSION (rev.8-82)	
TEAAS HISTORIC SITES INVENTORT		
	5. USGS Quad No. 3296-242 Site No. 78	81
County ELLIS		
County ELLIS ELL		
	UTM Pt. <u>14/722900/3578940</u> Acreage <u>less than one acre</u>	

Significance continued: phase of bungalow building. John H. Sharp, a local attorney, had this house built in 1913. He lived there through the 1930s.

Outbuildings: frame garage apartment.

# National Register of Historic Places Inventory—Nomination Form

For NPS use only received date entered

Continuation sheet	Item number all	Page 22
TEXAS HISTORIC SITES INVEN	ITORY FORM—TEXAS HISTORICAL COMM	ISSION (rev.8-82)
1. CountyELLIS	5, USGS Quad No 3296-242	
City/Rural ENNIS	EN UTM Sector_722-3579	Site No
2.Name Ennis High School	6. Date: Factual1916	E.t.
Address 501 N GAINES	6. Date: Factual 7. Architect/BuilderSanguinet	LSL
Address	/. Architect/Builder	r Heck-Lightfoot
3. OwnerEnnis Independent School	Dist. 8.Style/Type Jacobethan Re	vival influence
Address c/o Superintendent	9. Original Useinstitution	al-school
4. Block/Lot OTS/B1k 249/all	Present Use institution	al-school
0.Descriptiontwo-story on raised bas		
	nce; one-bay porch; tripartite f	
	er bay. Partially crenelated par	
	facade end bays. Decorative par	
	Tacade end Days. Decoracive par	ners set into
1. Present Condition <u>fair</u>	TON. The sector sector birth	
2. Significance ARCHITECTURE & EDUCAT		
	is design by the prominent Ft. W	
	phasizes the primary entry bay (	
3. Relationship to Site: Moved Date	or Original Site (describe)	a mostly residential
area northwest of the CBD.		
4. Bibliography	15. Informant Harlin J. Daupt	nin,Supt. of Schools
TAX ROLL, CITY DIRECTORY, SAM	NBORN MAG. RecorderHardy-Heck-Mon	Dre Date July 1985
DESIGNATIONS	PHOTO	) DATA
IRIS NoOld THC Code	B&W 4×5s	Slides 5
	35mm Negs	
R: Individual I Historic District	0	RME ROLL FRME
☐ Thematic ☐ Multiple-Resource	9	16 to
NR File Name		29 to 63 30
her		to 50 50
	NUATION PAGE	No. <u>2</u> of
TEXAS HISTORIC SITES INVEN	TORY FORM - TEXAS HISTORICAL COMMI	SSION (rev.8-82)
		. ,
	ELL 5. USGS Quad No 3296-242	Site No 759
City/Rural ENNIS	EN UTM Pt. 14/722700/3579:	100
2 Name Ennis High School	AcreageApproximately ·	two acres
	3	
Description continued: facade	<pre>parapet. Lintels (stuccoed?) a</pre>	at first & second
stories.		
Significance continued: deta	ils executed in light stone to a	contrast the red
しつしん して しれど せいにょしょうい ち のみちちょ	Serving as the Ennis High Sch	
	Serving as the Ennis High Schoor school. It is Ennis' oldest a	ool from 1916 to
1982, it now houses the junio	r school. It is Ennis' oldest e	ool from 1916 to exant school
1982, it now houses the junio building. Replaced windows h	er school. It is Ennis' oldest e ave moderately affected the stru	ool from 1916 to exant school ucture's integrity.
1982, it now houses the junio building. Replaced windows h Post-1936 structures on the s	r school. It is Ennis' oldest e	ool from 1916 to exant school ucture's integrity. ne high school,

## National Register of Historic Places Inventory—Nomination Form

For NPS use only received date entered

Continuation sheet	Item number all	Page 23
TEXAS HISTORIC SITES INVENTORY FOR		
1. County ELLIS ELL S	5. USGS Quad No. 3296-242	Site No754
City/Rural_ENNIS_EN	UTM Sector 722-3579	
2.NameMeredith-McDowal House6	6 Date: Factual 1898	Est
Address 701 N GAINES	7. Architect/Builder Hix McCan	1ess
	Contractor	
3.Owner Thelma Fay McDowal 8	8.Style/Typemodified L-pl.	an
Address_Same	9. Original Use residential	
4. Block/Lot UTS/Div. 18-3/Lot /	Present Useresidential	
O.Description Modified L-plan; one-story fram	ne dwelling; w/ weatherb	oard siding;
hip roof w/ gables w/ composition shi		
double-hung windows w/ 1/1 lights; si	ngle-door primary entra	nce w/ transom;
7-bay porch w/ hip roof wraps around	S. and E. elev. w/ turns	ed wood posts;
1. Present Condition good		
2. Significance ARCHITECTURE: One of the mos	t successfully rendered	and intact examples
of a modified L-plan Victorian dwelli	.ng, the most common lat	e nineteenth- and
early twentieth-century regional plan	type. The elaboration	of simpler
3. Relationship to Site: Moved Date o		
northwest of the CBD.		
4. Bibliography 15	5. Informant Thelma McDowal	
TAX ROLL, CITY DIRECTORY, SANBORN MAR	. RecorderHardy-Heck-Mo	ore Date July 1985
DESIGNATIONS	PHOT	o data
IRIS NoOld THC Code	DOUL AND	01:4 4
RTHL HABS (no.) TEX		RME ROLL FRME
R Individual Historic District		21 to
Thematic Multiple-Resource		33 to 63 34
NR File Name	- 64	$\frac{55}{1}$ to $\frac{55}{54}$
her	04	
CONTINUATION P	AGE	No2_ of
	J. 1. 2007.	
		ISSION (roy 9.92)
TEXAS HISTORIC SITES INVENTORY FOR	M TEXAS HISTORICAL COMM	133101N (18V.0-02)
TEXAS HISTORIC SITES INVENTORY FOR	M - TEXAS HISTORICAL COMM	13310IN (184.0-02)
1 County ELLIS		
1 County ELLIS	5 USGS Quad No 3296-242	Site No. 754
1. County ELLIS ELL ENNIS EN	5. USGS Quad No. <u>3296-242</u> UTM Pt. <u>14/722620/3579</u>	Site No754
1 County ELLIS	5 USGS Quad No 3296-242	Site No754
1 County <u>ELLIS</u> <u>ELL</u> S City/Rural <u>ENNIS</u> <u>EN</u> 2 Name <u>Meredith-McDowal House</u>	5. USGS Quad No. <u>3296-242</u> UTM Pt. <u>14/722620/3579</u> Acreage <u>less than one</u>	Site No754 300 acre
1.County <u>ELLIS</u> City/Rural <u>ENNIS</u> 2.Name <u>Meredith-McDowal House</u> Description continued: jig-sawn brack	5.USGS Quad No. <u>3296-242</u> UTM Pt. <u>14/722620/3579</u> Acreage <u>less than one</u> ets, Multiple roof pla	Site No. 754 300 acre nes created by the
1 County <u>ELLIS</u> City/Rural <u>ENNIS</u> 2 Name <u>Meredith-McDowal House</u> Description continued: jig-sawn brack intersection of hipped & gabled roofs	5.USGS Quad No. 3296-242 UTM Pt. <u>14/722620/3579</u> Acreage <u>less than one</u> sets. Multiple roof pla s create a picturesque c	Site No. 754 300 acre nes created by the omposition. Jig-
1 County <u>ELLIS</u> <u>ELL</u> City/Rural <u>ENNIS</u> <u>EN</u> 2.Name <u>Meredith-McDowal House</u> Description continued: jig-sawn brack	5.USGS Quad No. 3296-242 UTM Pt. <u>14/722620/3579</u> Acreage <u>less than one</u> sets. Multiple roof pla s create a picturesque c	Site No. 754 300 acre nes created by the omposition. Jig-

Significance continued: vernacular forms was favored by late nineteenthcentury designers because of its picturesque qualities. While the architect, Hix McCanless, is best known for his bungalows, the Meredith House reveals that in his earliest designs he worked with local building traditions. Built for E.C. and Connie Meredith. Owned by the R.T. McDowal family since 1919.

## **National Register of Historic Places Inventory—Nomination Form**

For NPS use only received date entered

Continuation sheet	Item number all	Page 24
TEXAS HISTORIC SITES INVENTORY	FORM - TEXAS HISTORICAL COMMISS	GION (rev.8-82)
1. County ELLIS ELL		, ,
City/Rural ENNIS EN	UTM Sector 724-3578	
2 Name Ennis Cotton Oil Company	6. Date: Factual	Est 1915
	7. Architect/Builder	ESt
	Contractor	
3.OwnerLeggett & Platt, %BT Henderso	n Cos Style/Type	
Address Box 1168, Plano, TX 75074	9 Original Use agricultural	processing
4. Block/Lot DT5/30-2,30-4	Present Use industrial	
O.Description Multistory metal commercial	building. Industrial comple	x. Multi-
story brick structure w/ parapet	provides entry to long indust	rial space placed
under steeply pitched metal roof.	Attached site plan distingu	ishes non-
contributing additions to the pla	nt.	
11. Present Condition fair		
2. Significance INDUSTRY: Ennis involve	ment in the cultivation, proc	essing and
marketing of cotton was responsib		
early twentieth century. The Enn		
3. Relationship to Site: Moved Date	or Original Site "(describe) in a	mostly warehouse,
manufacturing area south of the C	BD; adjacent to railroad trac	ks
14. Bibliography	15. Informant	
TAX ROLL, CITY DIRECTORY, SANBORN	MAR6. Recorder Hardy-Heck-Moor	e Date July 1985
DESIGNATIONS	PHOTO E	ATA
NRIS NoOld THC Code		Slides 4
BRTHL HABS (no.) TEX		_ Slides
	YEAR DRWR ROLL FRM	IE ROLL FRME
		5 to $18$ $36$
Thematic Internation Internat		
ther		
CONTINUATIO	ON PAGE	No. <u>2</u> of
TEXAS LUSTODIO SITES INVENTODY		NON (roy 9.92)
LEXAS HISTORIC SITES INVENTORY	FORM — TEXAS HISTORICAL COMMISS	NON (184.0-02)
1. County ELLIS ELL	5. USGS Quad No. 3296-241	Cito No. 1166
		Site No
	UTM Pt 14/7240407357840	V
City/Rural ENNIS EN 2. Name Ennis Cotton Dil Company	AcreageApproximately 4.	7 астеб

Significance continued: and its physical plant grew incrementally as early twentieth-century cotton industry expanded. The existing structure dates from c. 1915 and was built to contain the operations of the seed house. At the time of its construction it was part of a much larger complex, no longer standing, that included milling operations and a hull house.

The massive 1915 structure towers over much smaller, later structures classified as noncontributing because of age.

## National Register of Historic Places Inventory—Nomination Form

For NPS use only

received

date entered

Item number 4 25 Continuation sheet Page SEED HOUSE CA. 1915 BOUNDARY OF NOMINATED PROPERTY ST N SOUTHERN PACIFIC R.R KAUFMAN NON-CONTRIBUTING GITE NO. 1166 ADDITIONS ENNIS COTTON OIL CO. 800 BLK. G. KAUFMAN ENNIS, TEXAS Ô SCALE: 1"= APPX, 100' Continuation sheet

#### **United States Department of the Interior** National Park Service

## National Register of Historic Places Inventory—Nomination Form

For NPS use only received date entered

Page

	FORM — TEXAS HISTORICAL COMMISSION (rev.8-82)
1. County ELLIS ELL City/Burgl ENNIS	
City/Rural ENNIS EN	UTM Sector_722-3572
City/Rural        2. Name     Jolesch House       Address     504 W KNOX	6. Date: Factual Est900
Address _ 504 W KNUX	7. Architect/Builder Unknown
	Contractor
3.OwnerGlenn W. Austin	8. Style/Type modified L-plan
Address 504 W. Knox 4.Block/Lot 0T5/Blk 204/lot 3, W 13 FT of	9. Original Useresidential
4. Block/Lot UIS/BIk 204/16t 3, W 13 F1 6	t_2 Present Use
	half-story frame dwelling; gable roof w/
	1/1 lights; single-door primary entrance w/
	E. elev. w/ turned wood posts; jig-sawn
	nal turret marks primary elev. & entry.
1. Present Condition	
	al second story tower marks the entry and
	orian elaboration of a tradition modified
	tural porch trim and decorative gable
3. Relationship to Site: Moved Date	or Original Site <sup>#</sup> (describe)in a residential area
northwest of the CBD.	
4. Bibliography	15. Informant
TAX RULL, CITY DIRECTURY, SANBURN	NAG. Recorder Hardy-Heck-Noore Date July 1985
DESIGNATIONS	PHOTO DATA
IRIS No Old THC Code	B&W 4×5s Slides3
RTHL HABS (no.) TEX	
R: Individual Historic District	YEAR DRWR ROLL FRME ROLL FRME
Thematic Multiple-Resource	2 32 to
NR File Name	58 4 to 58 7
ner	to
CONTINUATIO	NPAGE No 2 of
CONTINUATIO	DN PAGE No of
	DN PAGE No. <u>2</u> of FORM—TEXAS HISTORICAL COMMISSION (rev.8-82)
TEXAS HISTORIC SITES INVENTORY F	FORM—TEXAS HISTORICAL COMMISSION (rev.8-82)
TEXAS HISTORIC SITES INVENTORY	FORM—TEXAS HISTORICAL COMMISSION (rev.8-82)

Item number all

Significance continued: treatment further distinguish this house as outstanding example of a once abundant plan type in the region. It was the home of Ike Jolesch, vice-president of the First National Bank of Ennis and proprietor of a dry goods store on S. Main West, known as the "Big Store."

OMB NO. 1024-0018 Expires 10-31-87

26

Expires 10-31-

# National Register of Historic Places Inventory—Nomination Form

For NPS use only received date entered Page 27

ISTORICAL COMMISSION ( No. 3296-241 723-3578 al derUnknown Contractor agricultural, indu ch originally housed inery remains intact inery remains intact ine	Site No. 622 Est. 1889/1954 Istrial Istrial is cotton t and in t and in in It has Idridge was
No. 3296-241 723-3578 al derUnknown Contractor agricultural, indu ch originally housen inery remains intact inery remains intact strial enterprises an ess and warehouse co 100 years. Joe Ba	Site No. 622 Est. 1889/1954 Istrial Istrial is cotton t and in t and in in It has Idridge was
al derUnknown Contractor agricultural, indu ch originally housed inery remains intac strial enterprises and ess and warehouse co 100 years. Joe Bai	ustrial ustrial 5 cotton t and in t and in no in . It has ldridge was
agricultural, ind agricultural, ind ch originally house inery remains intac strial enterprises an ess and warehouse co 100 years. Joe Ba	ustrial ustrial 5 cotton t and in t and in no in . It has ldridge was
ch originally house ninery remains intac strial enterprises and ess and warehouse co 100 years. Joe Ba	i cotton t and in no in . It has ldridge was
ess and warehouse co 100 years. Joe Bal	. It has Idridge was
Gaylan Beavers MEH, DM of HHM	Date July 1985
Photo data	
s Slic	les3
gs DRWR ROLL FRME 16 20 44 30	ROLLFRMEto44to
	No. <u>2</u> of
ISTORICAL COMMISSION (	rev.8-82)
4//23/60/33/6380	5
Ν	HISTORICAL COMMISSION ( No3296-241 14/723780/3578580 approximately 3 acres

## National Register of Historic Places Inventory—Nomination Form

For NPS use only

received

date entered

28 **Gontinuation sheet** Item number 4 Page LAMPAGAS E. Sec. BOUNDARY OF NOMINATED PROPERTY 18805 WARE . TRACKS HOUSE -EXPANDED 1917 WAREHOUSE REMODELED 1917) 19505) A the party of the second states of the second second states and the second second second second second second 1880s MORSE PRESS SITE NO. 622 ENNIG COTTON COMPRESS ď. III E. LAMPAGAS R MAIN WEGT ENNIS, TEXAS REMAINING PORTION OF 1917 WARE-PACIFIC SCALE 1"= APPX. 75' HOUSE SOUTHERN WAREHOUSE PP 100 PP 10 CA. 1973 (NON-CONTRI-BUTING) S. 19505 WAREHOUSES (NOT INCLUDED)

## National Register of Historic Places Inventory—Nomination Form

For NPS use only received date entered

Continuation sheet	Item numb	er all			Pa	<b>ge</b> 29	
TEXAS HISTORIC SITES INVENTO	RY FORM—TEXAS H	ISTORIC		IMISSIO	N (rev.8-	82)	
	LL 5. USGS Quad I						49
City/Rural_ENNIS_ENNIS	UTM Sector	723-35	577				
2. Name	6. Date: Factu	al			Est.	189	0
Address 722 W MADISON	7. Architect/Buil	der U	nknown				
3.Owner <u>Virgil Bibson</u>	8. Style/Type	Center	r-pass	age dwe	elling		_
Address 1213 Joly, Ennis, Texas 751	9. Original Use	res	identi	al			
4. Block/Lot Mary Langford Survey/Lot 1	02 Present Use	rest	identi	al			
O.Description <u>One-story frame dwelling</u>							
siding; gable roof w/ compositi							
hung windows w/ 2/2 lights; sin							
roof and turned columns across	central entry Da	ay, rea	ar ser	VICE E.	ii on	Nº EIE	۷.
1. Present Condition <u>fair</u> 2. Significance ARCHITECTURE: An unalt	orod intact co	otor-r		s dwoll	ling	2 5000	0.0
regional vernacular form of the							
altered examples in Ennis. Win	dows flanking th	ne entr	ry dis	place s	sideli	ghts i	n
altered examples in Ennis. Win 3. Relationship to Site: Moved Date	dows flanking th or Original Site	ne entr	ry dis		sideli	ghts i	n
altered examples in Ennis. Win 3. Relationship to Site: Moved Date southeast of the CBD; in a semi	dows flanking th or Original Site -rural setting	ne entr Y(des	ry dis	place s	sideli	ghts i	n
altered examples in Ennis. Win 3. Relationship to Site: Moved Date southeast of the CBD; in a semi 4. Bibliography Sanborn maps, City Direc	dows flanking th or Original Site -rural setting torie15. Informant	ne entr X(des	ry dis cribe)	place s in a ro	sideli esiden	ohts i tial a	n rea
altered examples in Ennis. Win 3. Relationship to Site: Moved Date southeast of the CBD; in a semi 4. Bibliography Sanborn maps, City Direc	dows flanking th or Original Site -rural setting torie15. Informant	ne entr X(des	ry dis cribe) -Heck-	place s in a ro Moore	sideli esiden Date	ohts i tial a	n rea
altered examples in Ennis. Win 3. Relationship to Site: Moved Date 	dows flanking th or Original Site -rural setting torie15. Informant 16. Recorder	ne entr X(des Hardy-	ry dis cribe) -Heck-  PH	place s in a ro Moore HOTO DAT/	sideli esiden Date	ohts i tial a eJul	n rea
<u>altered examples in Ennis. Win</u> 3. Relationship to Site: Moved Date <u>southeast of the CBD; in a semi</u> 4. Bibliography <u>Sanborn maps, City Direc</u> DESIGNATIONS IRIS NoOld THC Code	dows flanking th or Original Site -rural setting toriens. Informant 16. Recorder B&W 4×5	ne entr X(des Hardy-	ry dis cribe) -Heck-  PH	place s in a ro Moore HOTO DAT/	sideli esiden Date	ohts i tial a eJul	n rea
altered examples in Ennis. Win 3. Relationship to Site: Moved Date southeast of the CBD; in a semi 4. Bibliography <u>Sanborn maps</u> , City Direc DESIGNATIONS	dows flanking th or Original Site _rural setting toriens. Informant 16. Recorder B&W 4×5 B&W 4×5 S5mm Ne	Ydes Ydes Hardy-	ry dis cribe) -Heck-  PH	place : in a r Moore HOTO DAT/	sideli esiden Date	ghts i tial a gJul 4	n rea y 1985
<u>altered examples in Ennis. Win</u> 3. Relationship to Site: Moved Date <u>southeast of the CBD; in a semi</u> 4. Bibliography <u>Sanborn maps, City Direc</u> DESIGNATIONS IRIS NoOld THC Code Old THC Code RTHL HABS (no.) TEX R: Individual Historic District	dows flanking th or Original Site -rural setting toriens. Informant 16. Recorder B&W 4×5	Ydes Ydes Hardy-	ry dis cribe) -Heck- PH ROLL	place s in a r Moore HOTO DATA FRME	<u>sideli</u> esiden Date A Slides	ohts i tial a eJul	n rea y 1985
altered examples in Ennis. Win         3. Relationship to Site: Moved Date         southeast of the CBD; in a semi         4. Bibliography         Sanborn maps, City Direc         DESIGNATIONS         RIS No.       Old THC Code         RTHL       HABS (no.) TEX         R:       Individual         Historic District         Thematic       Multiple-Resource	dows flanking th        or Original Site         _rural setting         toriens. Informant         16. Recorder         B&W 4×5         S5mm Ne         YEAR	Ydes Ydes Hardy-	ry dis cribe) -Heck- PH ROLL 14	place s in a r Moore HOTO DATA FRME 18	sideli esiden Date A Slides to	ghts i tial a gJul 4 	n rea y 1985 FRME
Altered examples in Ennis. Win 3. Relationship to Site: Moved Date southeast of the CBD; in a semi 4. Bibliography <u>Sanborn maps</u> , City Direc DESIGNATIONS IRIS NoOld THC Code RTHL HABS (no.) TEX_ R: Individual Historic District	dows flanking th        or Original Site         _rural setting         toriens. Informant         16. Recorder         B&W 4×5         S5mm Ne         YEAR	Ydes Ydes Hardy-	ry dis cribe) -Heck- PH ROLL	place s in a r Moore HOTO DATA FRME	sideli esiden Date A Slides to to	ghts i tial a gJul 4	n rea y 1985
Altered examples in Ennis. Win 3. Relationship to Site: Moved Date southeast of the CBD; in a semi 4. Bibliography <u>Sanborn maps</u> , City Direc DESIGNATIONS IRIS NoOld THC Code RTHL HABS (no.) TEX R: Individual Historic District Thematic Multiple-Resource NR File Name	dows flanking th        or Original Site         _rural setting         toriens. Informant         16. Recorder         B&W 4×5         S5mm Ne         YEAR	Ydes Ydes Hardy-	ry dis cribe) -Heck- PH ROLL 14	place s in a r Moore HOTO DATA FRME 18	sideli esiden Date A Slides to	ghts i tial a gJul 4 ROLL	n rea y 1985 FRME
<u>altered examples in Ennis. Win</u> 3. Relationship to Site: Moved Date <u>southeast of the CBD; in a semi</u> 4. Bibliography <u>Sanborn maps, City Direc</u> DESIGNATIONS IRIS NoOld THC Code Old CODE 	dows flanking th        or Original Site         _rural setting         toriens. Informant         16. Recorder         B&W 4×5         S5mm Ne         YEAR	Ydes Ydes Hardy-	ry dis cribe) -Heck- PH ROLL 14	place s in a r Moore HOTO DATA FRME 18	to to to to	ghts i tial a g Jul 4 ROLL 49	n rea y 1985 FRME 22
Altered examples in Ennis. Win 3. Relationship to Site: Moved Date southeast of the CBD; in a semi 4. Bibliography <u>Sanborn maps</u> , City Direc DESIGNATIONS RIS NOOld THC Code RTHL HABS (no.) TEX R: Individual Historic District Thematic Multiple-Resource NR File Name	dows flanking th        or Original Site         -rural setting         toriens. Informant         16. Recorder         B&W 4×5         35mm Ne         YEAR	Ydes Ydes Hardy-	ry dis cribe) -Heck- PH ROLL 14	place s in a r Moore HOTO DATA FRME 18	to to to to	ghts i tial a gJul 4 ROLL	n rea y 1985 FRME 22
<u>altered examples in Ennis. Win</u> 3. Relationship to Site: Moved Date <u>southeast of the CBD; in a semi</u> 4. Bibliography <u>Sanborn maps, City Direc</u> DESIGNATIONS IRIS NoOld THC Code Old THC Code Old THC Code RTHL HABS (no.) TEX R: Individual Historic District Thematic Multiple-Resource NR File Name	dows flanking th        or Original Site         -rural setting         toriens. Informant         16. Recorder         B&W 4×5         35mm Ne         YEAR               ATION PAGE	ne entr "(des Hardy- 55 DRWR DRWR	ry dis cribe) -Heck- PH ROLL 14 49	place s in a r Moore HOTO DAT/ FRME 18 19	sideli esiden Date A Slides to to to	<u>qhts i</u> tial a <u>Jul</u> 4 <u>ROLL</u> 47 47	n rea y 1985 FRME 22
Altered examples in Ennis. Win 3. Relationship to Site: Moved Date southeast of the CBD; in a semi 4. Bibliography <u>Sanborn maps</u> , City Direc DESIGNATIONS IRIS NOOld THC Code RTHL HABS (no.) TEX_ R: Individual Historic District Thematic Multiple-Resource NR File Name her TEXAS HISTORIC SITES INVENTO	dows flanking th        or Original Site         _rural setting         toriens. Informant         16. Recorder         B&W 4×5         35mm Ne         YEAR            ATION PAGE         RY FORM TEXAS H	Hardy-	ry dis cribe) -Heck- PH ROLL 14 49 :AL COM	Place s in a r Moore HOTO DAT/ FRME 18 19 19 MMISSIO	sideli esiden Date A Slides to to to N (rev.8-	<u>ghts i</u> <u>tial a</u> <u>Jul</u> 4 <u>ROLL</u> 49 No. <u>2</u> 82)	n rea y 1985 FRME 22 of
Altered examples in Ennis. Win 3. Relationship to Site: Moved Date southeast of the CBD; in a semi 4. Bibliography Sanborn maps, City Direc DESIGNATIONS IRIS NoOld THC Code RTHL HABS (no.) TEX_ R: Individual Historic District Thematic Multiple-Resource NR File Name her CONTINU/ TEXAS HISTORIC SITES INVENTO 1. County ELLIS	dows flanking th        or Original Site         _rural setting         toriens. Informant         16. Recorder         B&W 4×5         35mm Ne         YEAR            ATION PAGE         RY FORM TEXAS H	Hardy- Hardy- SS DRWR ISTORIC No. 32	<u>-Heck-</u> PH ROLL 14 49 AL COM	Place s in a r Moore HOTO DAT/ FRME 18 19 19 MMISSIO	sideli esiden Date A Slides to to to N (rev.8-	<u>ghts i</u> <u>tial a</u> <u>Jul</u> 4 <u>ROLL</u> 49 No. <u>2</u> 82)	n rea y 1985 FRME 22 of
altered examples in Ennis. Win         3. Relationship to Site: Moved Date         southeast of the CBD; in a semi         4. Bibliography Sanborn maps, City Direc         DESIGNATIONS         JRIS No.         Old THC Code         RTHL       HABS (no.) TEX         R:       Individual         Historic District         NR File Name         her         TEXAS HISTORIC SITES INVENTO         1. County ELLIS	dows flanking th        or Original Site        or Original Site        lsetting         toriens. Informant         16. Recorder         B&W 4×5         35mm Ne         YEAR            ATION PAGE         RY FORM TEXAS H         S. USGS Quad H         N         UTM Pt.	ISTORIC	y dis cribe) -Heck- P⊢ ROLL 14 49 CAL COM 96-242 260/35	Place s in a r Moore HOTO DAT/ FRME 18 19 MMISSIO 77800	sideli esiden Date A Slides to to to to N (rev.8- N (rev.8-	<u>ghts i</u> <u>tial a</u> <u>Jul</u> 4 <u>ROLL</u> 49 No. <u>2</u> 82)	n rea y 1985 FRME 22 _ of

Significance continued: a variation from the standard fenestration pattern most often associated with this plan type.

Continuation sheet

### **United States Department of the Interior** National Park Service

## National Register of Historic Places Inventory—Nomination Form

For NPS use only received date entered Page 30

TEXAS HISTORIC SITES INVENTORY FORM	- TEXAS HISTORICAL COMMISSION (rev.8-82)
1 County ELLIS ELL 5	USGS Quad No. 3296-242 Site No. 1106
City/Rural_ENNISEN	UTM Sector_723-3579
2 Name 6	Date: Eactual Est 1905
Address 500 N MAIN E 7.	Architect/Builder Unknown
	Contractor
3. Owner <u>Acapito Fira, % W.W. Odom</u> 8.	Style/Type T-plan
Address 2501 Park, 75119 9.	Original Use residential
4 Block/Lot 075/34/Lot 1	Present lice residential
10.Description T-plan; one-story frame dwelling	
composition shingles; wood sash, doubl	
single-door entrances w/ transoms; por	
projecting wing with turned wood posts	; jig-sawn brackets; turned spindles;
1. Present Conditionfair	
2. Significance ARCHITECTURE: This modest T-p	lan dwelling survives as the best local
example of its type. Turned posts and	
porch remain intact, distinguish this	
3. Relationship to Site: Moved Date or northeast of the CBD.	Original Site "(describe) <u>in a residential area</u>
4. Bibliography 15.	Informant
TAX ROLL, CITY DIRECTORY, SANBORN MARE.	Recorder Hardy-Heck-Moore Date July 198
DESIGNATIONS	PHOTO DATA
IRIS NoOld THC Code	B&W 4×5s Slides4
THL HABS (no.) TEX	
R: Individual Historic District	YEAR DRWR ROLL FRME ROLL FRM
Thematic Multiple-Resource	35 12 to
NR File Name	56 19 to 56 23
her	to
CONTINUATION PAG	GE No. <u>2</u> of
TEXAS HISTORIC SITES INVENTORY FORM	TEXAS HISTORICAL COMMISSION (rev.8-82)
1. County ELLIS ELL 5. City/Rural ENNIS EN	USGS Quad No. 3296-242 Site No. 1106 UTM Pt. 14/723240/3579480
2. Name	Acreage less than one acre
	Acreage
	alas is sathing and . Deach wiswally
Description continued: imbricated shin dominates, following house contours.	gies in gable end. Forch visually

Item number all

in the 1920s and 1930s.

## **National Register of Historic Places Inventory**—Nomination Form

For NPS use only received date entered

	Rem number all Page 31
	FORM — TEXAS HISTORICAL COMMISSION (rev.8-82)
1. County ELLIS ELL	5. USGS Quad No. 3296-241 Site No. 1019
City/Rural_ENNIS_EN	UTM Sector 722-3580
2. Name H&TC Railroad Division Yd Shop	6. Date: Factual Est Est
Address 1311 N MAIN W	7 Architect/Ruilder Unknown
	Contractor
3.Owner Southern Pacific RR. Co.	8. Style/Type
Address C/O Foreman, same	9 Original Use commercial - transportation
4.Block/Lot see attached site plan	Present Use commercial - transportation
O.Description Upen plan; one-and-a-half-st	ory, load-bearing masonry machine shop for
the railroad; brick construction;	<pre>qable roof w/ corrugated metal covering;</pre>
wood-sash fixed windows; large ent	ry arches w/ brick moldings; stepped brick
cornice. Portions of the roof she	athing were destroyed by a tornado about
1. Present Conditionfair	
2 Significance ENGINEERING & TRANSPORTATI	ON: The decision by the H&TC Railroad to move
	oundhouse to Ennis in 1891 provided the
	of economic growth. The division yard and
3. Relationship to Site: Moved Date	or Original Site     %(describe) <u>bounded by the tracks</u> the H&TC) Railroad; north of the CBD.
A Different City Dispeterios Sophere	me hardy karrioka, horea of the opp.
4 Bibliography <u>City Directories</u> , Sanborn Maps	_ 15. Informant _ bugar blaspy
	16. Recorder Hardy-Heck-Moore Date July 19
DESIGNATIONS	PHOTO DATA
VRIS NoOId THC Code	B&W 4×5s Slides 8
RTHL HABS (no.) TEX	
R: Individual II Historic District	YEAR DRWR ROLL FRME ROLL FRM
Thematic     Multiple-Resource	2 10 to 2 1
NR File Name	
ner	
CONTINUATIO	N PAGE No. <u>2</u> of
TEXAS HISTORIC SITES INVENTORY F	ORM — TEXAS HISTORICAL COMMISSION (rev.8-82)
1. County ELLIS ELL	5. USGS Quad No. 3296-241 Site No. 1019
City/Rural ENNIS EN	UTM Pt. A. 14/722440/3580200 (continued)
2 Name H&TC Railroad Division Yd Shop	
Description continued: five years	ago. The framing system, however, remains
	oncrete. There has been no visible deter-
	ppearance, the building's structural
	ological potential exists, but is not tested.
	ck shop building remain in use. Approxi-
	e was demolished, but a portion of its
	g. Because so few complexes of this nature
and purpose still stand within Tex-	as, this property is being nominated on a

How week on 17

state level of significance. UTM references B. 14/722620/3580280 C. 14/722640/3580900 D. 14/722780/3580000

Dama 01

Continuation sheet

Continuation sheet

#### **United States Department of the Interior National Park Service**

## **National Register of Historic Places Inventory**—Nomination Form

For NPS use only received date entered Page 33

OMB NO. 1024-0018 Expires

10-31-87

12. Significance       ARCHITECTURE: This dwelling is the finest local example of an I house, which are found in limited numbers in Texas. The configuration of a centered decorated gable flanked by dormers and second-story balcony defies local         13. Relationship to Site: Moved       Date       or Original Site       (describe)       in a mostly residential area south of the CBD.         4. Bibliography       History of Ellis County       15. Informant	City/Rural_ENNIS	A Sector 723-3578 e: Factual hitect/Builder Unknown Contractor e/Type I-house ginal Useresidential sent Useresidential ory frame dwelling; w/ es; wood sash, double-h w/ transom; one-bay bo prick chimneys. Steep1 he finest local example xas. The configuration econd-story balcony def pinal Site /(describe) in a rmant order Hardv-Heck-Moore PHOTO D/ B&W 4x5s 35mm Negs ROLLFRME	Est. 1825 weatherboard ung windows w/ orch across entry y pitched of an I house, of a centered ies local mostly residential Date July 1983 ATA Slides 5 EROLL_FRME
2. Name_Farrar House       6. Date: Facual       Est. 1683         Address_601_S_MAIN_W       7. Architect/Builder_Unknown       Contractor         3. Owner_James_Rav_Mach       8. Style/Type_I=house       8. Style/Type_I=house         4. BlockLid_015/Div. 21=1/10t_1       Present Use_residential       9. Original Use_residential         9. Original Use_residential       9. Original Use_residential       9. Original Use_residential         10. Description_Center_hall, one room deep; two-story frame dwelling; w/ weatherboard       5. Style/Type_residential         10. Description_feature wood posts; exterior brick chimneys. Steeply pitched       11. Present Oution_fair         11. Present Outdion_fair       16. Steeply pitched         12. Significance_ARCHITECTURE: This dwelling is the finest local example of an I house, which are found in limited numbers in Texas. The configuration of a centered         decorated_gable_flanked_ov_dormers and second=story_blacony_defise local         33. Relationship to Site: Moved_Date_conder_mannet       Or Original Site_{describe} in a mostly residential         _area_south_of_the CODe	2. Name       Farrar House       6. Dat         Address       601 S MAIN W       7. Arc         3. Owner       James Ray Mach       8. Sty         Address       102 W. Lampasas, McKinney       9. Orig         4. Block/Lot       0TS/Div. 21-1/1ot I       Pre         10. Description       Center hall, one room deep; two-st       5.1 ding; gable roof w/ composition shingl         4/4 lights; single-door primary entrance       bay only w/ square wood posts; exterior         11. Present Condition       fair         12. Significance       ARCHITECTURE: This dwelling is t         which are found in limited numbers in Te       decorated gable flanked by dormers and s         13. Relationship to Site:       Moved       Date       or Orig	e: Factual Contractor Contractor Contractor contractor contractor	weatherboard ung windows w/ orch across entry y pitched of an I house, of a centered ies local mostly residential DateUlv 1983 ATA Date Slides E
3. Owner       James Rav Mach       B. Style/Type       I-house         Address       102 W. Lampasas. Mckinnev       9. Original Use       residential         4. Block/Lot       015/Div. 21-1/lot I       PresentUse       residential         0. Description       Center hall, one room deec; two-story frame dwelling; W/ weatherboard         singing qable roof W/ composition shingles; wood sash, double-hung windows W/         4/4 light; single-door primary entrance W/ transom; one-bay porch across entry         bav only w/ square wood posts; exterior brick chimneys. Steeply pitched         1. PresentOndition       fair         2. Significance       ARCHITECTURE: This dwelling is the finest local example of an I house.         which are found in limited numbers in Texas. The configuration of a centered         decorated gable flanked by dormers and second-story defies local         3. Relationship to Site: Moved       Date         mare scuth of the CBD.       Original Site         A. Bibliography       HISTORY of Ellis CDUNTY         15. Individual       Historic District         PHAR       DESIGNATIONS         PHOTO DATA         REI       Individual         PHISTORIC SITES INVENTORY FORM – TEXAS HISTORICAL COMMISSION (rev.8-82)         1. County       ELL         NR File Name       ELL	3. OwnerJames Ray Mach	Contractor e/Type I-house ginal Use residential sent Use residential ory frame dwelling; w/ es; wood sash, double-h w/ transom; ene-bay bo brick chimneys. Steep1 he finest local example xas. The configuration econd-story balcony def ginal Site (describe) in a rmant order Hardy-Heck-Moore PHOTO D/ B&W 4×5s 35mm Negs YEAR DRWR ROLL FRME	weatherboard ung windows w/ orch across entry y pitched of an I house, of a centered ies local mostly residential DateUlv 1983 ATA Date Slides E
3. Owner	3. OwnerJames Rav Mach	Contractor e/Type I-house ginal Use residential sent Use residential ory frame dwelling; w/ es; wood sash, double-h w/ transom; ene-bay bo brick chimneys. Steep1 he finest local example xas. The configuration econd-story balcony def ginal Site (describe) in a rmant order Hardy-Heck-Moore PHOTO D/ B&W 4×5s 35mm Negs YEAR DRWR ROLL FRME	weatherboard ung windows w/ orch across entry y pitched of an I house, of a centered ies local mostly residential Date July 1985 ATA Slides 5 EROLL_FRME
3. Owner       James Rav, Mach       8. Style/Type       1-house         Address       102 W. Lampasas, Mckinney 75000       9. Original Use       residential         9. Original Use       residential       9. Original Use       residential         9. Obscription       Center hall, one room deep; two-story frame dwelling; w/ weatherboard       5. Style/Type       1. Present Use         5. Style/Type       1. Present Ose       wood sash, double-hung windows w/         47.4 Tights; single-door primary entrance w/ transom; one-bay borch across entry       bay only w/ square wood posts; exterior brick chimneys. Steeply picted         1. Present Condition       fair       2. Significance       ARChITECTURE: This dwelling is the finest local example of an I house, winch are found in limited numbers in Texas. The configuration of a centered         decorated gable flanked by dormers and second-story balcony defies local       3. Relationship to Site: Moved Date or Original Site Weeschee) in a mostly residential         3. Relationship to Site:       Moved Date or Original Site Weeschee       No       1. July 198         ABDE/SOL, CITY DIFECTORY, SANBORN MeR Recorder       Hardy-Heck-Moore       Date July 198         ABIO and the DBD.       Simm Negs       Simm Negs       5. Sides 5         3. Relationship to Site Moved       Description Continued: Distict       YEAR DRWR ROLL FRME       ROLL FRME       Stee No       5.2 3.2<	0. Description <u>Center hall</u> , one room deep; two-st siding; gable roof w/ composition shingl 4/4 lights; single-door primary entrance bay only w/ square wood posts; exterior 1. Present Condition <u>fair</u> 2. Significance <u>ARCHITECTURE</u> : This dwelling is t which are found in limited numbers in Te decorated gable flanked by dormers and s 3. Relationship to Site: Moved Date or Orig area south of the CBD. 4. Bibliography <u>History of Ellis County</u> 15. Info TAX ROLL, CITY DIRECTORY, SANBORN MAR6. Rec DESIGNATIONS IRIS No. <u>Old THC Code</u> RTHL HABS (no.) TEX RI Individual Historic District Thematic Multiple-Resource NR File Name her CONTINUATION PAGE	e/Type <u>I-house</u> ginal Use <u>residential</u> sent Use <u>residential</u> ory frame dwelling; w/ es; wood sash, double-h w/ transom; one-bay bo brick chimneys. Steep1 he finest local example xas. The configuration econd-story balcony def ginal Site (describe) <u>in a</u> rmant order <u>Hardy-Heck-Moore</u> PHOTO D/ B&W 4x5s 35mm Negs YEAR DRWR ROLL FRME	weatherboard ung windows w/ orch across entry y pitched of an I house, of a centered ies local mostly residential Date July 1985 ATA Slides 5 EROLL_FRME
0. Description       Center hall, one room deec; two-story frame dwelling; w/ weatherboard         stding; gable roof w/ composition shingles; wood sach, double-hung windows w/         4/4 lights; single-door primary entrance w/ transom; one-day borch across entry         bay only w/ square wood posts; exterior brick chimneys. Steeply pitched         1. Present Condition       fair         2. Significance       ARCHITECTURE: This dwelling is the finest local example of an I house, which are found in limited numbers in Texas. The configuration of a centered decorated gable flanked by dormers and second-story balcony defies local         3. Relationship to Site: Moved       Date       or Original Site *(describe) in a mostly residential area south of the CBD.         area south of the CBD.       or Original Site *(describe) in a mostly residential area south of the CBD.       Date         Bibliography       Historic District       DESIGNATIONS       PHOTO DATA         RIS No.       Old THC Code       B&W 4x5s       Slides 5         BIS       Old THC Code       B&W 4x5s       Slides 5         NR File Name       CONTINUATION PAGE       No. 2 of _         TEXAS HISTORIC SITES INVENTORY FORM – TEXAS HISTORICAL COMMISSION (rev.8-82)       Slides 0.3296-241       Site No	0. DescriptionCenter hall, one room deep; two-st 	bry frame dwelling; w/ es; wood sash, double-h w/ transom; one-bay bo brick chimneys. Steep1 he finest local example xas. The configuration econd-story balcony def pinal Site (describe) <u>in a</u> rmant order <u>Hardy-Heck-Moore</u> PHOTO D/ B&W 4x5s 35mm Negs YEAR DRWR ROLL FRME	ung windows w/ rch across entry y pitched of an I house, of a centered ies local mostly residential DateJuly 198; ATA Slides EROLLFRME
0. Description       Center hall, one room deec; two-story frame dwelling; w/ weatherboard         stding; gable roof w/ composition shingles; wood sash, double-hung windows w/         4/4 lights; single-door primary entrance w/ transom; one-day borch across entry         bay only w/ square wood posts; exterior brick chimneys. Steeply pitched         1. Present Condition       fair         2. Significance       ARCHITECTURE: This dwelling is the finest local example of an I house, which are found in limited numbers in Texas. The configuration of a centered decorated gable flanked by domers and second-story balcony defies local         3. Relationship to Site:       Moved       Date       or Original Site (describe) in a mostly residential area south of the CBD.         4. Bibliography History of Ellis County       15. Informant	0. DescriptionCenter_hall, one room deep; two-st 	bry frame dwelling; w/ es; wood sash, double-h w/ transom; one-bay bo brick chimneys. Steep1 he finest local example xas. The configuration econd-story balcony def pinal Site (describe) <u>in a</u> rmant order <u>Hardy-Heck-Moore</u> PHOTO D/ B&W 4x5s 35mm Negs YEAR DRWR ROLL FRME	ung windows w/ rch across entry y pitched of an I house, of a centered ies local mostly residential DateJuly 198; ATA Slides EROLLFRME
0. Description       Center hall, one room deec; two-story frame dwelling; w/ weatherboard         stding; gable roof w/ composition shingles; wood sash, double-hung windows w/         4/4 lights; single-door primary entrance w/ transom; one-day borch across entry         bay only w/ square wood posts; exterior brick chimneys. Steeply pitched         1. Present Condition       fair         2. Significance       ARCHITECTURE: This dwelling is the finest local example of an I house, which are found in limited numbers in Texas. The configuration of a centered decorated gable flanked by dormers and second-story balcony defies local         3. Relationship to Site: Moved       Date       or Original Site (describe) in a mostly residential area south of the CBD.         4. Bibliography History of Ellis County       15. Informant	0. DescriptionCenter hall, one room deep; two-st 	bry frame dwelling; w/ es; wood sash, double-h w/ transom; one-bay bo brick chimneys. Steep1 he finest local example xas. The configuration econd-story balcony def pinal Site (describe) <u>in a</u> rmant order <u>Hardy-Heck-Moore</u> PHOTO D/ B&W 4x5s 35mm Negs YEAR DRWR ROLL FRME	ung windows w/ rch across entry y pitched of an I house, of a centered ies local mostly residential DateJuly 198; ATA Slides EROLLFRMM
stding; gable roof w/ composition shingles; wood sash, double-hung windows w/         4/4 lights; single-door primary entrance w/ transom; one-day borch across entry         bay only w/ square wood posts; exterior brick chimneys. Steeply pitched         Present Condition	<pre>siding; gable roof w/ composition shingl 4/4 lights; single-door primary entrance bay only w/ square wood posts; exterior 1. Present Conditionfair 2. SignificanceARCHITECTURE: This dwelling is t which are found in limited numbers in Te decorated gable flanked by dormers and s 3. Relationship to Site: Moved or Orig area south of the CBD. 4. BibliographyHistory of Ellis County 15. Info  TAX_RCLL, CITY_DIRECTORY, SANBORN_MAR6. Rec DESIGNATIONS RIS NoOld THC Code RTHL HABS (no.) TEX 1. Individual Historic District  Thematic Multiple-Resource  NR File Name CONTINUATION PAGE</pre>	es; wood sash, double-h w/ transom; one-bay bo brick chimneys. Steep1 he finest local example xas. The configuration econd-story balcony def jinal Site *(describe) <u>in a</u> rmant order <u>Hardy-Heck-Moore</u> PHOTO D/ B&W 4x5s 35mm Negs YEAR DRWR ROLL FRME	ung windows w/ y pitched of an I house, of a centered ies local mostly residential DateJuly 198: ATA Slides5 ROLL FRMM
4/4 lights; single-door primary entrance w/ transom; one-bay borch across entry bay only w/ square wood posts; exterior brick chimneys. Steeply pitched         9. Present Conditionfair         2. SignificanceARCHITECTURE: This dwelling is the finest local example of an I house, which are found in limited numbers in Texas. The configuration of a centered decorated gable flanked by dormers and second-story balcony defies local         3. Relationship to Site: Moved or Original Site (describe) in a mostly residential area south of the CBD.         4. BibliographyHistory of Ellis County 15. Informant TAX KCLL, CITY DIRECTORY, SANBORN MARE. Recorder Hardy-Heck-Moore Date July 198 DESIGNATIONS PHOTO DATA         RIS No Old THC Code B&W 4x5s Sides To To To	4/4 lights; single-door primary entrance         bay only w/ square wood posts; exterior         1. Present Condition	w/ transom; one-bay bo brick chimneys. Steep1 he finest local example xas. The configuration econd-story balcony def jinal Site *(describe) <u>in a</u> rmant order <u>Hardy-Heck-Moore</u> PHOTO D/ B&W 4×5s 35mm Negs YEAR DRWR ROLL FRME	orch across entry y pitched of an I house, of a centered ies local mostly residential DateJulv 198 ATA DateJulv 198 ATA DateJulv 198
bav only w/ square wood posts; exterior brick chimneys. Steeply pitched         Present Conditionfair         2. SignificanceARCHITECTURE: This dwelling is the finest local example of an I house, which are found in limited numbers in Texas. The configuration of a centered decorated gable flanked by dormers and second-story balcony defies local         3. Relationship to Site: MovedDate or Original Sitedescribe)in a mostly residential area south of the CBD.         3. Relationship to Site: MovedDate or Original Sitedescribe)in a mostly residential area south of the CBD.         4. BibliographyHistory of Ellis County 15. Informant 	bay only w/ square wood posts; exterior I. Present Condition	brick chimneys. Steepl he finest local example xas. The configuration econd-story balcony def pinal Site (describe) <u>in a</u> rmant order <u>Hardy-Heck-Moore</u> PHOTO D/ B&W 4×5s 35mm Negs YEAR DRWR ROLL FRME	y pitched of an I house, of a centered ies local mostly residential DateJuly 198 ATA Slides EROLLFRMM
<pre>1. Present Condition</pre>	1. Present Condition	he finest local example xas. The configuration econd-story balcony def pinal Site (describe) <u>in a</u> rmant order <u>Hardy-Heck-Moore</u> PHOTO D/ B&W 4×5s 35mm Negs YEAR DRWR ROLL FRME	of an I house, of a centered ies local mostly residential Date July 198: ATA Slides 5 EROLL_FRMM
2. Significance       ARCHITECTURE: This dwelling is the finest local example of an I house, which are found in limited numbers in Texas. The configuration of a centered decorated gable flanked by dormers and second-story balcony defies local         3. Relationship to Site: Moved       Date       or Original Site       //describe)       in a mostly residential area south of the CBD,         4. Bibliography       History of Ellis County       15. Informant	2. Significance <u>ARCHITECTURE: This dwelling is t</u> which are found in limited numbers in Te <u>decorated gable flanked by dormers and s</u> 3. Relationship to Site: Moved Date <u>or Orig</u> <u>area south of the CBD</u> . 4. Bibliography <u>History of Ellis County</u> 15. Info <u>TAX RCLL, CITY DIRECTORY, SANBORN MAR6</u> . Rec DESIGNATIONS RIS No. <u>Old THC Code</u> <u>RTHL</u> HABS (no.) TEX RTHL HABS (no.) TEX NR File Name NR File Name CONTINUATION PAGE	xas. The configuration econd-story balcony def jinal Site (describe) in a rmant order Hardv-Heck-Moore PHOTO D/ B&W 4×5s 35mm Negs YEAR DRWR ROLL FRME	of a centered ies local mostly residential DateJuly 198 ATA Slides EROLLFRMM
which are found in limited numbers in Texas. The configuration of a centered decorated gable flanked by dormers and second-story balcony defies local         3. Relationship to Site: Moved Date or Original Site %describe) in a mostly residential area south of the GBD.         4. Bibliography_History of Ellis County	which are found in limited numbers in Te         decorated gable flanked by dormers and s         3. Relationship to Site: Moved Date or Orig         area south of the CBD.         4. BibliographyHistory of Ellis County 15. Info	xas. The configuration econd-story balcony def jinal Site (describe) in a rmant order Hardv-Heck-Moore PHOTO D/ B&W 4×5s 35mm Negs YEAR DRWR ROLL FRME	of a centered ies local mostly residential DateJuly 198: ATA Slides EROLLFRMM
	decorated gable flanked by dormers and s         3. Relationship to Site: Moved Date or Orig         area south of the CBD.         4. Bibliography <u>History of Ellis County</u> 15. Info	econd-story balcony def jinal Site (describe) <u>in a</u> rmant order <u>Hardv-Heck-Moore</u> PHOTO D/ B&W 4×5s 35mm Negs YEAR DRWR ROLL FRME	ies local mostly residential DateJulv 198: ATA Slides5
3. Relationship to Site: Moved Date or Original Site Xdescribe) in a mostly residential area south of the CBD.         4. Bibliography History of Ellis County 15. Informant	3. Relationship to Site: Moved Date or Orig <u>area south of the CBD.</u> 4. Bibliography <u>History of Ellis County</u> 15. Info <u>TAX ROLL, CITY DIRECTORY, SANBORN MAR6</u> . Rec DESIGNATIONS RIS NoOld THC Code RTHL HABS (no.) TEX RTHL HABS (no.) TEX RID Individual Historic District Thematic Multiple-Resource NR File Name DESIGNATION PAGE	inal Site (describe) <u>in a</u> rmant order <u>Handv-Heck-Moore</u> PHOTO D/ B&W 4×5s 35mm Negs YEAR DRWR ROLL FRME	mostly residential DateJulv 198 ATA _ Slides5 
area south of the CBD.         4. Bibliography History of Ellis County 5. Informant         TAX RCLL, CITY DIRECTORY, SANBORN MARG Recorder Hardy-Heck-Moore Date July 196         DESIGNATIONS       PHOTO DATA         RIS NoOld THC Code       B&W 4x5sSlidesS         Individual       Historic District         Thematic       Multiple-Resource         NR File Name       Individual         CONTINUATION PAGE       No2 of         TEXAS HISTORIC SITES INVENTORY FORM — TEXAS HISTORICAL COMMISSION (rev.8-82)         1. County ELLIS       ELL_EN         City/Rural ENNIS       ELL_EN         Description continued; roof; dormer and gable pitch reflects Gothic influence. Center bay emphasized by entry porch, gable & jig-sawn bargeboard. Dormer	<u>area south of the CBD.</u> 4. Bibliography <u>History of Ellis County</u> 15. Info <u>TAX ROLL, CITY DIRECTORY, SANBORN MAR6</u> . Rec DESIGNATIONS RIS NoOld THC Code RTHL HABS (no.) TEX Individual Historic District Thematic Multiple-Resource NR File Name DESIGNATION PAGE	rmant order <u>Hardv-Heck-Moore</u> PHOTO D/ B&W 4×5s 35mm Negs YEAR DRWR ROLL FRME	DateJulv_198: ATA Slides5 EROLL_FRMI
TAX KCLL, CITY DIRECTORY, SANBORN MAG. Recorder       Hardv-Heck-Meare       Date       July 196         DESIGNATIONS       PHOTO DATA         RIS No.       Old THC Code       B&W 4x5s       Slides       5         Individual       HABS       (no.)       TEX       35mm Negs       Stides       5         R:       Individual       Historic District       35mm Negs       YEAR       DRWR       ROLL       FRME       ROLL       FRM         NR File Name       Multiple-Resource       19       23A       to       52       37         her       CONTINUATION PAGE       No.       2       of       52       57         L. County       ELLIS       ELL       5. USGS Quad No       3296-241       Site No.       1065         City/Rural       ENNIS       ELL       S. USGS Quad No       3296-241       Site No.       1065         City/Rural       ENNIS       EN       Acreage       less than one acre       2       0         Description       continued: roof; dormer and gable pitch reflects 6cthic influence.       Center bay emphasized by entry porch, gable & jig-sawn bargeboard.       Dormer	TAX KOLL, CITY DIRECTORY, SANBORN MAR6. Rec DESIGNATIONS RIS NoOld THC Code RTHL HABS (no.) TEX Individual Historic District Thematic Multiple-Resource NR File Name NR File Name CONTINUATION PAGE	order <u>Hardv-Heck-Moore</u> PHOTO D/ B&W 4×5s 35mm Negs _YEARDRWRROLLFRME	ATA Slides <u>5</u> EROLL_FRMI
TAX KCLL, CITY DIRECTORY, SANBORN MAKE Recorder       Hardv-Heck-Meare       Date       July 196         DESIGNATIONS       PHOTO DATA         RIS No.       Old THC Code       B&W 4×5s       Slides       5         Individual       HABS (no.)       TEX       35mm Negs       Stime       ROLL FRME       ROLL FRME       ROLL FRME         Individual       Historic District       35mm Negs       YEAR       DRWR ROLL FRME       ROLL FRME       to       52       32         NR File Name       Multiple-Resource       NN File Name       No.       2       of       52       32         her       CONTINUATION PAGE       No.       2       of       52       5       32         her       CONTINUATION PAGE       No.       2       of       5       32       5       32       5       32       32       5       32	TAX KOLL, CITY DIRECTORY, SANBORN MAR6. Rec DESIGNATIONS RIS NoOld THC Code RTHL HABS (no.) TEX Individual Historic District Thematic Multiple-Resource NR File Name Der CONTINUATION PAGE	order <u>Hardv-Heck-Moore</u> PHOTO D/ B&W 4×5s 35mm Negs _YEARDRWRROLLFRME	ATA Slides <u>5</u> EROLL_FRMI
DESIGNATIONS       PHOTO DATA         RIS No.       Old THC Code       B&W 4×5s       Slides       5         RTHL       HABS (no.) TEX       35mm Negs       Step Site No.       FRME       ROLL FRME         Individual       Historic District       YEAR       DRWR       ROLL FRME       ROLL FRME       ROLL FRME       ROLL FRME       To       52       35         NR File Name       Multiple-Resource       NR File Name       No.       2       of	DESIGNATIONS  RIS NoOld THC Code RTHL HABS (no.) TEX R: Individual Historic District Thematic Multiple-Resource NR File Name ner CONTINUATION PAGE	PHOTO D/ B&W 4×5s 35mm Negs YEAR DRWR ROLL FRME	ATA Slides <u>5</u> EROLL_FRMI
RTHL       HABS (no.) TEX       35mm Negs         A:       Individual       Historic District       YEAR       DRWR       ROLL       FRME       ROLL       FRME         Thematic       Multiple-Resource       19       23A       to       52       33         ner       State       52       27       to       52       33         ner       CONTINUATION PAGE       No.       2       of       52       53         No.       Z       of       52       53       54 </td <td>RTHL HABS (no.) TEX      Individual Historic District     Thematic Multiple-Resource     NR File Name  ner CONTINUATION PAGE</td> <td>35mm Negs YEAR DRWR ROLL FRME</td> <td></td>	RTHL HABS (no.) TEX      Individual Historic District     Thematic Multiple-Resource     NR File Name  ner CONTINUATION PAGE	35mm Negs YEAR DRWR ROLL FRME	
RTHL       HABS (no.) TEX       35mm Negs         A:       Individual       Historic District       YEAR       DRWR       ROLL       FRME       ROLL       FRME         Thematic       Multiple-Resource       19       23A       to       52       33         ner       State       52       27       to       52       33         ner       CONTINUATION PAGE       No.       2       of       52       53         No.       Z       of       52       53       54 </td <td>RTHL HABS (no.) TEX      Individual Historic District     Thematic Multiple-Resource     NR File Name  ner CONTINUATION PAGE</td> <td>35mm Negs YEAR DRWR ROLL FRME</td> <td></td>	RTHL HABS (no.) TEX      Individual Historic District     Thematic Multiple-Resource     NR File Name  ner CONTINUATION PAGE	35mm Negs YEAR DRWR ROLL FRME	
A:       Individual       Historic District       YEAR       DRWR       ROLL       FRME       ROLL       FRME         Image: NR File Name       Multiple-Resource       19       23A       to       52       33         Inder       Image: State Sta	R: Individual Historic District Thematic Multiple-Resource NR File Name Der CONTINUATION PAGE	YEAR DRWR ROLL FRME	
Image: Intermatic Interm	Thematic Multiple-Resource NR File Name  Ter  CONTINUATION PAGE		A to
NR File Name       52       27       to       52       33         ner       CONTINUATION PAGE       No2       of         CONTINUATION PAGE         TEXAS HISTORIC SITES INVENTORY FORM — TEXAS HISTORICAL COMMISSION (rev.8-82)         1. County         LLIS        5. USGS Quad No. 3296-241       Site No         City/Rural_ENNIS        5. USGS Quad No. 3296-241       Site No         City/Rural_ENNIS        Acreage       14/723860/3578340         Z: Name_Farrar House       Acreage       1ess than one acre         Description continued: roof; dormer and gable pitch reflects Gothic influence.       Center bay emphasized by entry porch, gable & jig-sawn bargeboard.       Dormer	NR File Name	19 23	IO IO
to       to         CONTINUATION PAGE       No. 2 of _         TEXAS HISTORIC SITES INVENTORY FORM — TEXAS HISTORICAL COMMISSION (rev.8-82)         1. County ELLIS       ELL         City/Rural ENNIS       ELL         S. USGS Quad No. 3296-241       Site No. 1065         UTM Pt.       14/723860/3578340         Acreage       less than one acre         Description continued: roof; dormer and gable pitch reflects Gothic influence.         Center bay emphasized by entry porch, gable & jig-sawn bargeboard.	CONTINUATION PAGE	52 27	to 52 32
ELL S. Site No. 1065         County       ELL S. Site No. 1065         City/Rural       ENNIS         S. Name       Farrar House         Description       conf; dormer and gable pitch reflects Gothic influence. Center bay emphasized by entry porch, gable & jig-sawn bargeboard. Dormer			to
ELL S. Site No. 1065         County       ELL S. Site No. 1065         City/Rural       ENNIS         S. Name       Farrar House         Description       conf; dormer and gable pitch reflects Gothic influence. Center bay emphasized by entry porch, gable & jig-sawn bargeboard. Dormer			
ELLIS       ELL       5. USGS Quad No, 3296-241       Site No. 1065         City/Rural_ENNIS       EN       UTM Pt. 14/723860/3578340       Site No. 1065         2: Name_Farrar House       Acreage       less than one acre         Description continued: roof; dormer and gable pitch reflects Gothic influence. Center bay emphasized by entry porch, gable & jig-sawn bargeboard.       Dormer	TEXAS HISTORIC SITES INVENTORY FORM -		No. <u>2</u> of
City/Rural_ENNIS       EN       UTM Pt.       14/723860/3578340         2:Name_Farrar House       Acreage       less than one acre         Description continued: roof; dormer and gable pitch reflects Gothic influence. Center bay emphasized by entry porch, gable & jig-sawn bargeboard.       Dormer		EXAS HISTORICAL COMMISSI	ION (rev.8-82)
City/Rural_ENNISEN_UTM Pt: <u>14/723860/3578340</u> 2:Name_Farrar HouseAcreage_ <u>less than one acre</u> Description continued: roof; dormer and gable pitch reflects Gothic influence. Center bay emphasized by entry porch, gable & jig-sawn bargeboard. Dormer		7264-241	01 N 107 F
2:Name Farrar House Acreage less than one acre Description continued: roof; dormer and gable pitch reflects Gothic influence. Center bay emphasized by entry porch, gable & jig-sawn bargeboard. Dormer			
Description continued: roof; dormer and gable pitch reflects Gothic influence. Center bay emphasized by entry porch, gable & jig-sawn bargeboard. Dormer			
Center bay emphasized by entry porch, gable & jig-sawn bargeboard. Dormer	2: Name Acr	age	-
Center bay emphasized by entry porch, gable & jig-sawn bargeboard. Dormer	Description continued, roof, dormer and	able nitch reflects Go	this influence
alazion tramen DV MOLDIDOS. CADDeo DV imbrirated shindles. Lorder dilasters			

Item number all

found elsewhere in the region. It was the home T. B. Farrar, a prominent farmer and cattleman who came to Ellis County in 1880. The Farrars owned the property into the 1930s.

Continuation sheet

#### **United States Department of the Interior** National Park Service

## National Register of Historic Places Inventory—Nomination Form

For NPS use only received date entered

1. County ELLIS ELL	DRM — TEXAS HISTORICAL COMMISSION (rev.8-82) 5. USGS Quad No. 3296-241 Site No. 1068
City/Rural_ENNISEN	UTM Sector_723-3578
2.Name_ J. B. Moorhead House	6. Date: Factual _1510 Est
COAL O MATH II	
Address HIT W	7. Architect/Builder
3.Owner Donald G. Watts	Contractor
Address 200 W. Knox, Ennis TX 75119	8. Style/lype Fesidential
4.Block/Lot OTS/Div. 26-1/Lots 5,6	9. Original Use
4 Block/Lot 010/01/1 10 1/2005 0,0	onry dwelling of brick; hip roof w/ gables
	ves; wood-sash double windows w/ 1/1 lights;
	ansom and sidelights; 3-bay porch w/ hip
	terior brick chimneys; hip dormer on front;
11. Present Condition _ Good; Addition at rear a	
12 Significance ARCHITECTURE: An early 20t	h-century structure showing Bungalow and
	conry construction less common than frame.
Former home of farmer J.B. Moorhead	
	_ or Original Site (describe) _prominently sited on
corner facing RR tracks in older re	esidential/industrial area.
14. Bibliography Ennis City Directories 1925,	
1931, Tax Rolls, Sanborn Maps	16. Recorder Peter Flagg Maxson Date July 1986
DESIGNATIONS	PHOTO DATA
NRIS NoOld THC Code	B&W 4×5s Slides3
RTHL HABS (no.) TEX	
IR Individual I Historic District	YEAR DRWR ROLL FRME ROLL FRME
Thematic Multiple-Resource	19 26A to
	52 22 to 52 26
NR File Name	
ther	to
	to
OtherCONTINUATION	to
CONTINUATION TEXAS HISTORIC SITES INVENTORY FO	Image       to       100         Image       No2_ of         DRM TEXAS HISTORICAL COMMISSION (rev.8-82)         5. USGS Quad No
CONTINUATION TEXAS HISTORIC SITES INVENTORY FO	to         to           I PAGE         No2_ of

Item number all

Description continued: pediment over entry bay of porch.

Page 34

NPS Form 10-900-a (3-82)

#### **United States Department of the Interior** National Park Service

## National Register of Historic Places Inventory—Nomination Form

OMB NO 1024-0018 Expires 10-31-87

For NPS use only

received

date entered

Item number 4 Page 32 Continuation sheet SITE NO. 1019 SOUTHERN PACIFIC SHOP BUILDING 1311 N. MAIN WEST SHOP EHNIG, TEXAS BUILDING SCALE: 1"= GITE OF APPX. 150' ROUNDHOUSE W. MOORE TURNTABLE MCKINNE BOUNDARY OF NOMINATED PROPERTY Ż W. LINDEN

## National Register of Historic Places Inventory—Nomination Form

For NPS use only received date entered

Continuation sheet	Item number all	Page 35
TEXAS HISTORIC SITES INVENTO	RY FORM - TEXAS HISTORICAL COMMIS	SION (rev.8-82)
1 County ELLIS	700/ 34/	Site No. 905
City/Rural_ENNIS_E	N UTM Sector 722-3579	
2 Name Ransom House	6. Date: Factual	Est. 1900
	7. Architect/Builder Unknown	
3.OwnerAustin B. Beckham	8 Style/Type Modified L-plan	1
Address <u>Same</u> 4. Block/Lot <u>OTS/Blk 111/lot S 65 FT of</u> 0. Description <u>Modified L-plan; two-stor</u>	9. Original Use residential	
4. Block/Lot OTS/Blk 111/1ot S 65 FT of	F 1 & 2 Present Useresidential	
O.DescriptionModified L-plan; two-stor	ry frame dwelling; w∕ weatherboa	aro siding;
	ion shingles; wood sash, double-	
	ary entrance w/ transom; five-t	
	d E. elev. w/ Doric columns: sur	iburst motif
1. Present Condition		
2. Significance ARCHITECTURE: This mod	iified L-plan dwelling is a good	local example of
	acular forms. It is a less comm	
version of numerous, mostly one	e-story houses similarly designe	
3. Relationship to Site: Moved Date area northwest of the CBD.		a mostly residently
4. Bibliography	15. Informant	
TAX ROLL, CITY DIRECTORY, SANBO	IRN MAR6. Recorder	re Date July 1985
DESIGNATIONS	РНОТО	DATA
IRIS NoOld THC Code	B&W 4×5s	Slides 4
RTHL HABS (no.) TEX		
R: Individual I Historic District		ME ROLL FRME
Thematic Multiple-Resource	5 6	6 to
NR File Name	60 1	11 to 60 14
her		to
CONTINU	ATION PAGE	No. <u>2</u> of
CONTINUE	ANONTAGE	
TEXAS HISTORIC SITES INVENTO	RY FORM - TEXAS HISTORICAL COMMIS	SION (rev.8-82)
	LL 5. USGS Quad No. 3296-241	
2.NameRansom House		
2.Name	Acreageless than one ac	
Description continued: in porc Jig-sawn corner brackets.	h pediment. Imbricated shingle	≥s in gable ends.
Significance continued: conser	vatively embellished with Victo	orian and
	ansom owned the house in the 1°	

the 1930s.

Continuation sheet

## **United States Department of the Interior** National Park Service

# National Register of Historic Places Inventory—Nomination Form

For NPS use only received

date entered

		1090 30
TEXAS HISTORIC SITES INVENTORY FO	RM-TEXAS HISTORICAL COMMISS	(ION (rev 8-82)
1. County _ELLIS ELL	5. USGS Quad No. 3296-242	
City/Rural_ENNISEN	UTM Sector 722-3579	Site No
2 Name Morton House	6 Date: Eastual	Eat 1900
2.NameMorton_House Address1007_N_MCKINNEy	7 Architect/Ruilder	Est
	Contractor	
3.Owner <u>Rose Marie Schovajsa</u>	8 Style/Type U-plan	
Address Same	9 Original Use residential	
4 Block/Lot 075/Div. 13-1/lot 13, 14	Present Use residential	
Address <u>Same</u> 4 Block/Lot <u>OTS/Div. 13-1/lot 13, 14</u> 0.Description <u>U-plan; two-story frame dwell</u> i	ng; w/ weatherboard siding	, cable roof w/
composition shingles; wood sash, dou	ble-hung windows w/ 1/1 lig	ghts; single-
door primary entrance w/transom; thr	ee-bay porch w/ pent roof i	within front-
projecting wings w/ squared wood bal	usters. Slender Doric colum	nns support first
Present Condition		
2. SignificanceARCHITECTURE: An unusual U-p		
of this plan type, Originally an L-	plan, changed to U-plan bei	tween 1909 %
1915. It was the home of C. S. Mort		
Relationship to Site: Moved Date north of the CBD.		
Bibliography TAX ROLL, CITY DIRECTORY, SANBORN MA	15 Informant	
TAX ROLL, CITY DIRECTORY, SANBORN MA	16. Recorder Hardy-Heck-Moore	Date July 1985
DESIGNATIONS	PHOTO D	AIA
RIS NoOld THC Code	B&W 4×5s	Slides3
RTHL HABS (no.) TEX	35mm Negs	
Individual Historic District	YEAR DRWR ROLL FRM	E ROLL FRME
Thematic     Multiple-Resource	5 23	2 to
NR File Name	60 28	6 to 60 30
er		to
CONTINUATION	PAGE	No2 of
ContinoAlion		
TEXAS HISTORIC SITES INVENTORY FOR	RM—TEXAS HISTORICAL COMMISS	ION (rev.8-82)
County_ELLISELL	5. USGS Quad No	Site No 885
City/Rural ENNIS EN	UTM Pt14/722700/3579760	)
NameMorton_House	Acreage <u>less than one acr</u>	.e
Description continued: floor porch;	slender columns w/ jig-sawr	i brackets &
frieze at the second story. Imbrica	ted shingles in gable.	
Significance continued: H. & T. C. (	Railroad in the 1920s.	

Item number a11

P.

Page 36

## National Register of Historic Places Inventory—Nomination Form

OMB NO. 1024-0018 Expires 10-31-87

For NPS use only received

date entered

Continuation sheet	Item number all	Page 37
TEXAS HISTORIC SITES INVENTORY F	FORM — TEXAS HISTORICAL COMMISS	SION (rev.8-82)
1. County ELLIS ELL		
City/Rural ENNIS EN	UTM Sector 724-3578	
2.NameGillespie Farm	6. Date: Factual	Est1900
Address 908 S MULBERRY	7. Architect/Builder Unknown	
	Contractor	
3.Owner	8. Style/Type Hoditied L-plan	awelling
Address 908 5. Mulberry, Ennis TX 7511	9. Original Use <u>residential</u>	
4.Block/Lot James Jackson Survey/Lot 578	_ Present Useresidential	1
0.Description <u>One-story frame dwelling w/</u>		
roof w/ gable extensions; roof w/		
sash, double-hung windows w/ 1/1 l		sned root and
box columns wraps around W. elev.;	jigsawn bargeboard.	
1. Present Condition fair		
2. SignificanceARCHITECTURE: This local		
a more elaborate version at 807 N.		
a vernacular L-plan dwelling into		
3. Relationship to Site: Moved Date	or Original Site (describe) and	semi-rural area
southeast of the CBD; near the fro	ntage road of Interstate Hig	nway 45,
4.Bibliography <u>City Directories</u>	15. Informant ESTEILE GILLESPIC	- 1.1 + 100
	16. RecorderHardy-Heck-Moor	e Date July 198:
DESIGNATIONS	ΡΗΟΤΟ Ε	DATA
RIS NoOld THC Code	B&W 4×5s	Slides 3
RTHL HABS (no.) TEX		
R: Individual Historic District	YEAR DRWR ROLL FRM	IE ROLL FRME
Thematic Multiple-Resource	28 2	5 to
NR File Name	51 1.	1 to 51 16
ner		to
CONTINUATIO	N PAGE	No. <u>2</u> of
TEXAS HISTORIC SITES INVENTORY F	FORM—TEXAS HISTORICAL COMMISS	iION (rev.8-82)
	7.000	
1. County ELLIS	5. USGS Quad No. 3296-241	Site No1269
City/Rural_ENNISEN	UTM Pt. 14/724760/3578900	J
2.NameGillespie Farm	Acreage less than one acr	

## National Register of Historic Places Inventory—Nomination Form

For NPS use only

received

date entered

Continuation sheet	Item number all	Page 38
TEXAS HISTORIC SITES INVEN	TORY FORM — TEXAS HISTORICAL COM	MISSION (rev.8-82)
1. County _ELLIS	ELL 5. USGS Quad No 3296-242	
City/Rural_ENNIS	EN UTM Sector_722-3578	One No
	6. Date: Factual1902	Est
	0.Date. Factuar 7.Architect/BuilderHix McCa	niess
		tor
3.OwnerKathrine and Jessie Mae T	Plfair & Style/Type	
Address Same	9. Original Useresidentia	1
4.Block/Lot0T5/B1k 204/1ot 9, 10, E	1/2 8 Present Uco residentia	1
0.DescriptionTwo-story frame dwellin	10: W/ weatherboard siding: him	ront w/ wood
shingles: wood sash, double-h	ung windows w/ 1/1 lights; sin	ole-coor primary
entrance w/ transom and sidel	ights; eight-bay porch w/hip r	onf wraps around F
	d wood balusters; interior bri	
1. Present Condition	a wood barabeer by interior bit	
2. SignificanceARCHITECTURE: A succ	essful synthesis of a four cou	are plan with
	designed by prolific local ar	
	ing house, an example of a loc	
northwest of the CBD	or Original Site (describe)	
4. Bibliography	15. Informant <u>Katherine &amp; J</u>	essie Telfair
TAX ROLL, CITY DIRECTORY, SAN	IBURN MAG Recorder Hardy-Heck-M	oore Date July 1985
DESIGNATIONS		DTO DATA
IRIS NoOld THC Code	B&W 4×5s	Slides 3
	35mm Negs	
R: Individual I Historic District		FRME ROLL FRME
Thematic  Multiple-Resource	9	10 to
NR File Name		16 to 63 17
her		to
CONTIN	NUATION PAGE	No. <u>2</u> of
TEXAS HISTORIC SITES INVENT	TORY FORM - TEXAS HISTORICAL COM	MISSION (rov 8-82)
1. County ELLIS	ELL 5. USGS Quad No. 3296-242	Site No. 808
City/Rural_ENNIS	ELL         5. USGS Quad No.         3296-242           EN         UTM Pt.         14/722920/357	8980
2.NameTelfair House	Acreage less than one	
2. Name	Acleage chan enc	
Description continued: corbel	ed caps; secondary entry at re	ar of corch
	ced facade, rectangular massin	
	distinguishing features of the	
ruiracueca haicu pahhaire gle	everydatening teacores of cu	e Neullassildi
Revival style. Outbuildings:	metal ched/careet	

Significance continued: has been owned by two generations of the Telfair family, beginning with railroad man John Spier Telfair.

	CONTRACTOR OF STREET, ST.

#### **United States Department of the Interior National Park Service**

## **National Register of Historic Places Inventory**—Nomination Form

OMB NO. 1024-0018 Expires 10-31-87

For NPS use only

received

date entered

Continuation sheet	Item number all	Page 39
TEXAS HISTORIC SITES INVEN	TORY FORM - TEXAS HISTORICAL COMM	ISSION (rev.8-82)
1. CountyELLIS		Site No806
City/Rural_ENNIS	EN UTM Sector 722-3579	Sile No
2.NameEain House		E . t
Address 403 N PRESTON	7. Architect/Builder Unknown	ESI
Address	7. Architect/Builder	
3.Owner Kathryn J. Blanchard		n
Address Same	8. Style/ type residential	
4.Block/Lot OTS/Blk 206/lot 1, 2, 3	9. Original Use <u>residential</u>	
10.Description <u>Bungalow</u> plan; two-stor	Present Use	dipat bip coof
	gles and exposed rafter ends; w	
	r sash over single lower sash,	
	<u>ch w/ gable roof across entry b</u>	ay only w/
11. Present Condition good		
12. Significance <u>ARCHITECTURE</u> : Bunga		
	nd porte-cochere are fused with	
	a successful large-scale bungal	
13. Relationship to Site: Moved Date northwest of the CBD.	or Original Site (describe) <u>1 n</u>	a residential area
14. Bibliography	15. Informant <u>Kathryn</u> J. Bla	nchard
TAX ROLL, CITY DIRECTORY, SAN	IBORN MAB. Recorder Hardy-Heck-Mo	ore Date July 1985
DESIGNATIONS		TO DATA
NRIS No Old THC Code	B&W 4×5s	Slides 5
	35mm Negs	
IR: Individual II Historic District	YEAR DRWR ROLL F	FRME ROLL FRME
Thematic Multiple-Resource	9	8 to
NR File Name		13 to 63 14
other 14		to
CONTIN	NUATION PAGE	No. <u>2</u> of
TEXAS HISTORIC SITES INVEN	TORY FORM—TEXAS HISTORICAL COMM	ISSION (rev.8-82)
		. ,
1. CountyELLIS	ELL 5. USGS Quad No. 3296-242	Site No806
City/Rural_ENNIS	EN UTM Pt. 14/722840/3579	100
2.NameFain_House	Acreage less than one	acre
	ed brick piers; porte cochere a	
	supports, extended rafter ends.	
	ment of sun room wing are disti	
	rick; masonry block) porch pier	s. Outbuildings:
garage apt., greenhouse.		

Significance continued: This is one of the city's best examples of the melding of a four square house with bungalow detailing.

## National Register of Historic Places Inventory—Nomination Form

For NPS use only

received

date entered

Continuation sheet	Item number all	<b>Page</b> 40
TEXAS HISTORIC SITES INVENTORY FOR	M TEXAS HISTORICAL COM	MISSION (rev.8-82)
. County_ELLISELL	5. USGS Quad No. <u>3296-242</u> UTM Sector <u>722-3579</u>	
Address 501 N PRESTON	6. Date: Factual	Est1917
		10r 10
3.Owner Louis E. Eisenwine Same	9. Original Useresidentia	1
Address	Prosent lise residentia	1
Description Two-story, load-bearing masonry	y dwelling; brick; hip i	roof w/ gables
w/ composition shingles; wood sash,		
single light sash; single-door prima		
w/ gable roof across entry bay only a	w/ brick piers; squared	wood balusters;
Present Condition		
Significance ARCHITECTURE: While the Neoc.	lassical Revival style -	found wide expression
in Texas, few examples were construct		
one of the few load-bearing masonry w	residences in town. Ho	me of Will Weather-
Relationship to Site: Moved Date( northwest of the CBD; located on a c		n a residential area
Bibliography1 	15. Informant	oore Date July 198
DESIGNATIONS	РНС	DTO DATA
RIS NoOld THC Code	B&W 4×5s	Slides5
RTHL HABS (no.) TEX		
Individual I Historic District	YEAR DRWR ROLL	FRME ROLL FRMI
Thematic Multiple-Resource	9	7 to
NR File Name	63	9 to 63 12
er		to
CONTINUATION F	PAGE	No. <u>2</u> of
TEXAS HISTORIC SITES INVENTORY FOR	RM — TEXAS HISTORICAL COM	MISSION (rev.8-82)
County ELLIS	5. USGS Quad No. <u>3296-242</u> UTM Pt. <u>14/722780/357</u>	
City/Rural_ENNISENENENENENEN	Acreage less than one	

Significance continued: ford in the 1920s and 1930s.

Continuation sheet

#### **United States Department of the Interior** National Park Service

## National Register of Historic Places Inventory—Nomination Form

OMB NO. 1024-0018 Expires 10-31-87

For NPS use only

**Page** 41

received

date entered

1 County ELLIS	ELL	T LIDOD A		96-242	0.1-		04
1. CountyELLIS City/RuralENNIS	EN	UTM Sector	NO	579	Site	NO	<u>v 1</u>
2.NameE.K. Atwood House		OTM Sector     Contained	19	25	Eat		
		_ 6. Date. Fact _ 7. Architect/Bu			ESI.		
		_ 7. Architect/Bu		Contractor			
3.OwnerMildred J. Burden		8 Style/Type	Georg				
		9. Original Use					
4.Block/Lot _OTS/Div. 18-1/lot 1		Present Lise	res	idential			
0.Description Center hall, two rooms	s deep:	two-story a	wellin	o: w/ brick	veneer	; gabì	e
roof w/ composition shingles							
single-door primary entrance							t
roof across entry bay only w							
1. Present Conditionexcellent							
2. SignificanceARCHITECTURE: This i	is the t	est local e	example	of a Georg	ian Rev	/ival	
dwelling. Only a few simila	arly st	yled houses	were e	rected in E	nnis.	Built	
for E. K. Atwood and his wit							
3. Relationship to Site: Moved Date		or Original Site	∛des	cribe) <u>in a</u>	resider	ntial a	rea
northwest of the CBD			(200				
4. Bibliography		15. Informant	Mildre	d J. Burden			
Sanborn maps		16. Recorder	Hardy	-Heck-Moore	Dat	e Jul	y 1985
DESIGNATIONS				PHOTO D/			
RIS NoOld THC Code		BRW 4	50		Slides	5	
	EX				olides_		
R: Individual Historic District	-^	YEAR	DRWR	ROLL FRME		ROLL	FRME
Thematic Multiple-Resource	د			9 6	to		
NR File Name				63 4	to	63	8
			1		to		1
			-				-
CONT	INUATION	N PAGE			1	No. <u>2</u>	_ of
					ON (***** 0	0.0)	
TEXAS HISTORIC SITES INVE	NIGHTE	JRM - TEXAS	HISTORIC	AL COMINISSI	ON (rev.o	-82)	
1. CountyELLIS	ELL		No. 32	96-242	Cite	. N.=	804
City/Rural_ENNIS	EN	5. USGS Quad	NO	740/3579260	Site	INO	004
2.NameE.K. Atwood House			1000 +	<u>74073377200</u>	B		
		_ Acreage _	1855 L	nan vie auf	C		

Item number all

dormers typical of style.

## National Register of Historic Places Inventory-Nomination Form

OMB NO. 1024-0018 Expires 10-31-87

-			IPS			-	-11	2
г	OL	n	122	U	50	U	ш	ſ

received

date entered

Continuation sheet	Item number all	Page 45
TEXAS HISTORIC SITES INVENTORY	FORM - TEXAS HISTORICAL COMM	ISSION (rev.8-82)
1. CountyELLISELL		· ,
City/Rural_ENNIS_EN		One No
2. NameMatthews-Atwood House	6 Date: Factual 1908	Est
Address 307 N SHERMAN	7. Architect/BuilderHix McCan	less
	Contracto	5 5 1
3.Owner Mrs. Felix Atwood	8. Style/Type Neoclassical	Revival
Address Same	9 Original Lise residential	
4.Block/Lot _ OTS/B1k 157/Lot 9, 10	Present Use residential	
0.Description Four square plan; two-story		
hip roof w/ gables w/ composition		
w/ 1/1 lights; single-door primar		
bay porch w/ hip roof across S. e	elev. w/ fluted lonic column	s; square wood
1. Present Condition		
2. Significance ARCHITECTURE: Locally pr		
this Neoclassical Revival house,		
with the style. This is a good 1		
3. Relationship to Site: Moved Date	or Original Site (describe)	a residential area
northwest of the CBD.	And And And And And	and
4. Bibliography <u>WHO'S WHO IN AMERICA</u>	15. Informant Mrs. Felix Atw	
TAX ROLL, CITY DIRECTORY, SANBORN	HAR DY HECK-HE	Date July 1985
DESIGNATIONS	PHOT	fo data
IRIS NoOld THC Code	B&W 4×5s	Slides 7
AND HOLE AND CODE TEX		
R: Individual Historic District		FRME ROLL FRME
☐ Thematic ☐ Multiple-Resource	8	7 to
NR File Name	62	30 to 62 34
her		to
CONTINUATI	ION PAGE	No. <u>2</u> of <u>2</u>
TEXAS HISTORIC SITES INVENTORY	FORM-TEXAS HISTORICAL COMM	IISSION (rev.8-82)
1. CountyELLISELL	= 5. USGS Quad No. 3296-242	Site No B54
City/Rural_ENNISEN	UTM Pt. 14/722960/3579	
2 Name Matthews-Atwood House	Acreage less than one	
2 Name	Acreage	
Description continued: balusters;	interior brick chimneys.	Finials can bin &
gable peaks. Center bay emphasiz		
fluted Ionic columns. One-story		
columns. Pilasters mark corners.		barn converted to
garage; greenhouse.	, sacourrornys, yazeoo,	
	- of the Notthews Grothers D	Anartmant Storn
Significance continued: co-owner in McKinney, Texas, built this dw		

Felix was a prominent attorney in Dallas. His widow Martha Templeton Atwood

now resides in the house.

## National Register of Historic Places Inventory—Nomination Form

For NPS use only received \_\_\_\_\_\_\_ date entered

Continuation sheet	Item number all	Page 46
TEXAS HISTORIC SITES INVENTORY	FORM - TEXAS HISTORICAL CO	MMISSION (rev 8-82)
1. County _ELLISEL		Site No. 117
City/Rural_ENNISEN	UTM Sector 722-3579	Site No117
Olymon McCanless-Williams House	UIM Sector <u>122 3377</u>	
2.NameMcCanless-Williams House Address402_W_TYLER	6. Date: Factual	ESI
1 Ouror Jeaneta Morris		ractor
3. Owner Jeaneta Morris	8. Style/ lype Keociassic	
Address Same 4.Block/Lot <u>OTS/Div. 16-2/Lot R</u>	9. Original Use	101
0.Description	Present Use	w/ composition
U.Description State uwerring,	NY DITER AGUEGL <sup>1</sup> HTD 1001	W/ COMPOSICION
shingles; wood sash, double-hung		
entrance; three-bay porch w/ flat		
wood balusters; contrasting brick	K used decoratively to cr	eate quoins, entry
1. Present Condition excellent		
2. Significance ARCHITECTURE: Well-known		
house for himself in 1910 with ti		
elements in mind. Among his many		
3. Relationship to Site: Moved Date northwest of the CBD.	or Original Site (describe)	in a residential area
4. BibliographyCity Hall THC marker appl.	15 Informant Jeaneta Mor	ris, Sugar Glaspy
TAX ROLL, CITY DIRECTORY, SANBOR!	MANG Recorder Hardy-Heck	-Moore Date July 198
DESIGNATIONS		PHOTO DATA
IRIS NoOld THC Code		Slides4
	35mm Negs	
R: 🔲 Individual 📃 Historic District	YEAR DRWR ROLL	
Thematic Multiple-Resource	4	5 to
NR File Name		31 to 61 33
her		to
CONTINUAT	ION PAGE	No. <u>2</u> of
TEXAS HISTORIC SITES INVENTORY	FORM — TEXAS HISTORICAL CC	JMMISSION (rev.8-82)
1. County ELLIS	5. USGS Quad No. 3296-24	2 Site No 117
City/Rural_ENNISEN	UTM Pt. 14/722700/3	
2.Name McCanless-Williams House	Acreage less than o	
Description continued: architrave	e, pier pedestal. Segmen	tal arches over
windows. Second story balustrade		
Hipped roof dormer breaks facade		
lions decorate deep overhanging e		
····	edebarternyr wood	
Significance continued: Building	(Site No. 953) Dity Us	11 (Site No 420) +
1905 Jobo Down Duildies /Dits M-	751)	11 (DICE NO. 4207, CRE Vie (Cite Ne (CE7)
1905 John Rowe Building (Site No.	our and the leftair Ho	MPE (DILE NO. 400).

Significance continued: Building (Site No. 953), City Hall (Site No. 420), 1905 John Rowe Building (Site No. 351) and the Telfair House (Site No. 953) McCanless also was a surveyor and was the city engineer for many years. By 1918 the house was owned by M.B. Williams who maintained ownership through the 1930s. Γ

2

### **United States Department of the Interior** National Park Service

## National Register of Historic Places Inventory—Nomination Form

received

For NPS use only

date entered

Address       Same       9. Original Use       residential         4. Block/Lot       OTS/Div. 19-4/Lot C       Present Use       residential         0. Description       Nodified L-plan; two-story frame dwelling; w/ weatherboard siding;         hip roof w/ qables w/ composition shingles; wood sash, double-hung windows         w/ 1/1 lights; single-door primary entrance w/ transom; two-bay porch w/         hip roof within front-projecting wing w/ squared wood balusters;         Present Condition       good         2. Significance       ARCHTECTURE: This is a well-executed and intact example of a modified         L-plan dwelling, the most common regional plan type. An austere appearance         marks the near end for the use of ornate Victorian embellishment after 1900.         3. Relationship to Site: Moved       Date         northwest of the CBD       or Original Site         1. Bibliography       15. Informant       Jerry & Debbie Hammond         1. Bibliography       Old THC Code       B&W 4x5s       Slides       4         3. Sim Negs       Sides       4       Sim Negs       Sides       4         1. Individual       Historic District       YEAR       DRWR ROLL FRME       ROLL FRME         ctrylkyraf       Multiple-Resource       Sus 4/4       30       10       64 <td< th=""><th>Continuation sheet</th><th>Item number all</th><th>Page 42</th></td<>	Continuation sheet	Item number all	Page 42
CiryPhyral_ENNIS	TEXAS HISTORIC SITES INVENTORY	FORM - TEXAS HISTORICAL COMMI	SSION (rev.8-82)
CiryPhyral_ENNIS	1 County ELLIS ELI	5 USGS Quad No 3296-242	Site No 830
2. Name       Neal House       6. Date: Factual 1991       Est.         Address       7.4 Architect/Builder       Unknown         3.0wner       Jerry & Debbie Hammond       8. Stylef/type       Modified L-plan         Address       Same       9. Original Use residential         4. Block/Lot       Disropion       Nodified L-plan; two-story frame owelling; w/ weatherboard siding;         hip roof w/ gables w/ composition shingles; wood sash, double-tung windows       w/ 1/1 lights; single-door primary entrance w/ transom; two-bay porch w/         hip roof w/ gables w/ composition shingles; wood sash, double-tung windows       w/ 1/1 lights; single-door primary entrance w/ transom; two-bay porch w/         hip roof w/ gables w/ composition good       2. Significance       Address         2. Significance       Address       Side transpir two-bay porch w/         hip roof w/ gables       framost compon regional plan type. An austere appearance         marks the near end for the use of ornate Victorian embellishment after 1900.       in a residential area         1. Present Condition       Old The Code       B&W 4x5s       Sides_4         1. Bibliography       15. Informant       Jerry & Debble Hammond       Jerv & Lebble Hammond         1. Ark ROLL, CITY DIRECTORY, SANBORN MAG Recorder       Hardy-Heck-Hoore       Date       July 19         DESIGNATIONS       PHOT	City/Bural ENNIS EN	UTM Sector 722-3579	
3. Owner       Jerry & Debble Hammond       8. Style/Type       Modified L-plan         Address       Same       9. Original Use       residential         4. Block/Lot       OTS/Div. 19-4/Lot C       Present Use       residential         0. Description       Nodified L-plan; two-story frame dwelling; w/ weatherboard siding;         hip roof w/ gables w/ composition sningles; wood sash, double-hung windows         w/ 1/1 lights; single-door primary entrance w/ transom; two-bay porch w/         hip roof w/ gables.         Present Condition       good         2. Significance       ARCHITECTURE:         Present Condition       good         2. Significance       ARCHITECTURE:         I prosent Condition       good         2. Significance       ARCHITECTURE:         I prosent Condition       good         2. Significance       ARCHITECTURE:         I present Condition       good         2. Significance       ARCHITECTURE:         I present Condition       good         3. Relationship to Site: Moved       Date         ort west of the CBU       or Original Site         4. Bibliography       15. Informant       Jerry & Debbie Hammond         TAX ROLL, CITY DIRECTORY, SANBORN MA®, Recorder       Hardy-Heck-Moore <td< td=""><td>2 Name Neal House</td><td>6 Date: Factual 1901</td><td>Est.</td></td<>	2 Name Neal House	6 Date: Factual 1901	Est.
3. Owner       Jerry & Debble Hammond       8. Style/Type       Modified L-plan         Address       Same       9. Original Use       residential         4. Block/Lot       OTS/Div. 19-4/Lot C       Present Use       residential         0. Description       Nodified L-plan; two-story frame dwelling; w/ weatherboard siding;         hip roof w/ gables w/ composition sningles; wood sash, double-hung windows         w/ 1/1 lights; single-door primary entrance w/ transom; two-bay porch w/         hip roof w/ gables.         Present Condition       good         2. Significance       ARCHITECTURE:         Present Condition       good         2. Significance       ARCHITECTURE:         I prosent Condition       good         2. Significance       ARCHITECTURE:         I prosent Condition       good         2. Significance       ARCHITECTURE:         I present Condition       good         2. Significance       ARCHITECTURE:         I present Condition       good         3. Relationship to Site: Moved       Date         ort west of the CBU       or Original Site         4. Bibliography       15. Informant       Jerry & Debbie Hammond         TAX ROLL, CITY DIRECTORY, SANBORN MA®, Recorder       Hardy-Heck-Moore <td< td=""><td>Address 704 N PRESTON</td><td>7. Architect/Builder Unknown</td><td></td></td<>	Address 704 N PRESTON	7. Architect/Builder Unknown	
3.Owner       Jerry & Debbie Hammond       8. StylerType       Modified L-pian         Address       Same       9. Original Use       residential         Address       Same       9. Original Use       residential         Block(Lot_OT5/Div. 19-4/Lot C       Present Use       residential         Description       Nodified L-plan; two-story frame dwelling; w/ weatherboard siding;         hip roof w/ qables w/ composition shingles; wood sash, double-hung windows         w/ 1/1 lights; single-door primary entrance w/ transom; two-bay porch w/         hip roof within front-projecting wing w/ squared wood balusters;         Present Condition       godd         Significance       ARCHTIECTURE: This is a well-executed and intact example of a modified         L-plan dwelling, the most common regional plan type. An austere appearance         marks the near end for the use of ornate Victorian embellishment after 1900.         Stellography       15. Informant       Jerry & Debbie Hammond         1AX KOLL, CITY DIRECTORY, SANBORN MAR Rocerder       Hardy-Heck-Moore       Date       July 19         DESIGNATIONS       PHOTO DATA         RIS No.       Old THC Code       B&W 4x5s       Slides       4         Individual       Historic District       Strm Negs       No.       2.0 f_         TEXAS HISTORIC SITES INVENTOR		Contractor	
Address       Same       9. Original Use       residential         4. Block/Lot       OTS/Div. 19-4/Lot C       Present Use       residential         0. Description       Modified L-plan; two-story frame dwelling; w/ weatherboard siding:       into residential         hip roof w/ gables w/ composition shingles; wood sash, double-hung windows         w/ 1/1 lights; single-door primary entrance w/ transom; two-bay porth w/         hip roof within front-projecting wing w/ squared wood balusters;         Present Condition       good         2. Significance       ARCHITETURE: This is a well-executed and intact example of a modified         L-plan dwelling, the most common regional plan type. An austere appearance         marks the near end for the use of ornate Victorian embellishment after 1900.         3. Relationship to Site: Moved       Date         orthwest of the CBD       or Original Site       ¥describe) in a residential area         northwest of the CBD       sinformant       Jerry & Debie Hammond         164: ROLL, CITY DIRECTORY, SANBORN MAG, Recorder       Hardy-Heck-Moore       Date       July 19         DESIGNATIONS       PHOTO DATA         RIS No       Old THC Code       B&W 4x5s       Slides       4         Individual       Historic District       YEAR       No       E       64       30	3.Owner Jerry & Debbie Hammond	8. Style/Type Modified L-pla	JU
A Block/Lot	Address Same	9. Original Use residential	
D. Description       Modified L-plan; two-story frame dwelling; w/ wetherboard siding;         hip roof w/ gables w/ composition shingles; wood sash, double-hung windows         w/ 1/1 lights; single-door primary entrance w/ transom; two-bay porch w/         hip roof within front-projecting wing w/ squared wood balusters;         Present Condition       good         2. Significance       ARCHIECTURE; This is a well-executed and intact example of a modified         L-plan       dwelling, the most common regional plan type. An austere appearance         marks the near end for the use of ornate Victorian embellishment after 1900.         3. Relationship to Site: Moved       Date         northwest of the CBD         4. Bibliography       15. Informant         1. Bibliography       15. Informant         1. A KÖLL, CITY DIRECTÜRY, SANBÜRN MAß, Recorder       Hardy-Heck-Moore         DESIGNATIONS       PHOTO DATA         RIS No.       OID THC Code       B&W 4x5s.       Slides         1. Individual       Historic District       YEAR       DRWR ROLL FRME       to         YEAS HISTORIC SITES INVENTORY FORM – TEXAS HISTORICAL COMMISSION (rev.8-82)       to       64       30         No.       2. of _       Surgers and corner brackets; hipped roof       w/         New Neal House       Acreage       Less than one acre	4.Block/Lot OTS/Div. 19-4/Lot C	Present Use residential	
hip roof w/ gables w/ composition shingles; wood sash, double-hung windows         w/ 1/1 lights; single-door primary entrance w/ transom; two-bay porch w/         hip roof within front-projecting wing w/ squared wood balusters;         Presen Condition good         2. Significance ARCHITECTURE: This is a well-executed and intact example of a modified L-plan dwelling, the most common regional plan type. An austere appearance marks the near end for the use of ornate Victorian embellishment after 1900.         3. Relationship to Site: Moved Date or Original Site (describe) in a residential area northwest of the CBU         1. Bibliography       15. Informant Jerry & Debbie Hammond         1. Bibliography       16. Individual         1. Bibliography       15. Informate Stress Misson Reg         3: Individual       Historic District         YEAR       PRWR ROLL FRME         RIS No.       Old THC Code         B&W 4x5s       Slides 4              Old THC Code         NR File Name       Sus	O.Description Modified L-plan; two-story	frame dwelling; w/ weatherbo	ard siding;
hip roof within front-projecting wing w/ squared wood balusters;         Present Condition	hip roof w/ gables w/ composition	n shingles; wood sash, double	e-hung windows
<pre>1. Present Condition</pre>	w/ 1/1 lights; single-door primar	ry entrance w/ transom; two-b	ay porch w/
2. SignificanceARCHITECTURE: This is a well-executed and intact example of a modified 	hip roof within front-projecting	wing w/ squared wood baluste	ers;
L-plan dwelling, the most common regional plan type. An austere appearance marks the near end for the use of ornate Victorian embellishment after 1900.         3. Relationship to Site: Moved Date or Original Site X describe) in a residential area northwest of the CBD         4. Bibliography	1. Present Condition good		
L-plan dwelling, the most common regional plan type. An austere appearance marks the near end for the use of ornate Victorian embellishment after 1900.         3. Relationship to Site: Moved Date or Original Site X describe) in a residential area northwest of the CBD         4. Bibliography	2. SignificanceARCHITECTURE: This is a	well-executed and intact exa	ample of a modified
3. Relationship to Site: Moved Dateor Original Site (describe)in a residential area	L-plan dwelling, the most common	regional plan type. An aust	tere appearance
Inorthwest of the CBD         1. Bibliography       15. Informant       Jerry & Deblie Hammond         TAX ROLL, CITY DIRECTORY, SANBORN MAG Recorder       Hardy-Heck-Moore       Date       July 19         DESIGNATIONS       PHOTO DATA         RIS No.       Old THC Code       B&W 4x5s       Slides       4         Individual       Historic District       Smm Negs       ROLL FRME       ROLL FRME         Individual       Historic District       YEAR DRWR ROLL FRME       ROLL FRME       ROLL FRME         Individual       Historic District       YEAR DRWR ROLL FRME       ROLL FRME       ROLL FRME         Individual       Historic District       YEAR DRWR ROLL FRME       ROLL FRME       ROLL FRME         Individual       Hultiple-Resource       10       28A       to       64         Intermediation       Multiple-Resource       No2 of       64       30       to         Intermediation       ELL       5. USGS Quad No. <u>3296-242</u> Site No830       330         It. County       ELLIS       5. USGS Quad No. <u>3296-242</u> Site No830       330         It. County       ELLIS       5. USGS Quad No. <u>3296-242</u> Site No830       330         It. County       ENNIS			
DESIGNATIONS       PHOTO DATA         RIS No.       Old THC Code       B&W 4×5s       Slides       4         RIS No.       RTHL       HABS (no.) TEX       35mm Negs       35mm Negs         R:       Individual       Historic District       35mm Negs       YEAR       DRWR ROLL FRME       ROLL FRME         NR File Name       Multiple-Resource       YEAR       10       28A       to       64       30         her       CONTINUATION PAGE       No.       2       of       0	northwest of the CBV		
DESIGNATIONS       PHOTO DATA         RIS No.       Old THC Code       B&W 4×5s       Slides       4         RIS No.       RTHL       HABS (no.) TEX       35mm Negs       35mm Negs         R:       Individual       Historic District       35mm Negs       YEAR       DRWR ROLL FRME       ROLL FRME         NR File Name       Multiple-Resource       YEAR       10       28A       to       64       30         her       CONTINUATION PAGE       No.       2       of       0	4. Bibliography	15. Informant Jerry & Debbie	Hammond
DESIGNATIONS       PHOTO DATA         RIS No.       Old THC Code       B&W 4×5s       Slides       4         RIS No.       RTHL       HABS (no.) TEX       35mm Negs       35mm Negs         R:       Individual       Historic District       35mm Negs       YEAR       DRWR ROLL FRME       ROLL FRME         NR File Name       Multiple-Resource       YEAR       10       28A       to       64       30         her       CONTINUATION PAGE       No.       2       of       0	TAX ROLL, CITY DIRECTORY, SANBORI	N MAB Becorder Hardy-Heck-Mod	ore Date July 1985
RIS No.       Old THC Code       B&W 4×5s       Slides       4         RIS No.       RTHL       HABS (no.) TEX       35mm Negs       YEAR       DRWR       ROLL       FRME       ROLL       FR         Individual       Historic District       YEAR       DRWR       ROLL       FRME       ROLL       FR         Individual       Historic District       YEAR       DRWR       ROLL       FRME       ROLL       FR         Individual       Historic District       YEAR       DRWR       ROLL       FR       ROLL       FR         Individual       Historic District       Multiple-Resource       YEAR       DRWR       ROLL       FR         Intersection       Multiple-Resource       Multiple-Resource       No.       2       of       0			
Image: State individual			
R:       Individual       Historic District       YEAR       DRWR       ROLL       FRME       ROLL       FRME         Individual       Multiple-Resource       10       28A       to       64       30         NR       File Name       64       30       to       64       30         ner       CONTINUATION PAGE       No.       2       of       64         CONTINUATION PAGE         TEXAS HISTORIC SITES INVENTORY FORM TEXAS HISTORICAL COMMISSION (rev.8-82)         1. County       ELLIS       5. USGS Quad No.       3296-242       Site No.       830         City/Rural       ENNIS       EN       0       14/722720/3579400       830         2. Name       Neal House       Acreage       1ess than one acre       830         Description continued:       square wood posts; interior brick chimnevs w/       Acreage       1ess than one acre         Mibricated shingles in gable end; jig-sawn corner brackets; hipped roof       w/ intersecting gables.       0utbuildings:       frame garage & shed.			Slides4
Import in the initial indiction of the position of the position of the initial indiction of the initial indiction.         Initial initialinitial initinitial initial initial initial initial init			
Internationation       Internationation       Internationation       Internationationation         NR File Name       Internationationation       Internationationation       Internationationation       Internationationation         Internationationation       Internationationationation       Internationationationation       Internationationationation       Internationationationation       Internationationationation       Internationationationation       Internationationationation       Internationationationation       Internationationationationationation       Internationationationationationationationatio			
Intrine Nume       to         Intermediate       Ito         CONTINUATION PAGE       No2 of _         TEXAS HISTORIC SITES INVENTORY FORM — TEXAS HISTORICAL COMMISSION (rev.8-82)       Ito         1. County       ELLIS       5. USGS Quad No. 3296-242       Site No830         City/Rural       ENNIS       ELL       S. USGS Quad No3296-242       Site No830         2. Name       Neal House       Acreage       14/722720/3579400	,		
CONTINUATION PAGE       No2 of _         CONTINUATION PAGE       No2 of _         TEXAS HISTORIC SITES INVENTORY FORM — TEXAS HISTORICAL COMMISSION (rev.8-82)         1. County ELLIS       ELL ENNIS       S. USGS Quad No3296-242       Site No830         Of _         Continued: ELLIS       S. USGS Quad No3296-242       Site No830         UTM Pt14/722720/3579400         OF	NR File Name	64	
TEXAS HISTORIC SITES INVENTORY FORM — TEXAS HISTORICAL COMMISSION (rev.8-82)         1. County       ELL         City/Rural       ENNIS         2. Name       Neal House         Description continued:       square wood posts; interior brick chimneys w/         imbricated shingles in gable end; jig-sawn corner brackets; hipped roof         w/ intersecting gables.       Butbuildings:	her		to
1. County       ELL       5. USGS Quad No.       3296-242       Site No.       830         City/Rural       ENNIS       UTM Pt.       14/722720/3579400       Name       Name       Neal House       Acreage       less than one acre       830         2. Name       Neal House       Acreage       less than one acre       830         Description continued:       square wood posts; interior brick chimneys w/       acreage       less than one acre         imbricated shingles in gable end; jig-sawn corner brackets; hipped roof       w/ intersecting gables.       Butbuildings:       frame garage & shed.	CONTINUAT	ION PAGE	No. <u>2</u> of
City/Rural_ENNIS       EN       UTM Pt.       14/722720/3579400         2. Name_Neal House       Acreage       less than one acre         Description continued:       square wood posts; interior brick chimneys w/         imbricated shingles in gable end; jig-sawn corner brackets; hipped roof         w/ intersecting gables.       Outbuildings:	TEXAS HISTORIC SITES INVENTORY	Y FORM — TEXAS HISTORICAL COMMI	SSION (rev.8-82)
City/Rural_ENNIS       EN       UTM Pt.       14/722720/3579400         2. Name_Neal House       Acreage       less than one acre         Description continued:       square wood posts; interior brick chimneys w/         imbricated shingles in gable end; jig-sawn corner brackets; hipped roof         w/ intersecting gables.       Outbuildings:		3294-242	01 No. 930
2.Name Neal House Acreage less than one acre Description continued: square wood posts; interior brick chimneys w/ imbricated shingles in gable end; jig-sawn corner brackets; hipped roof w/ intersecting gables. Outbuildings: frame garage & shed.		E 5. USGS Quad No. <u>3276 242</u>	
Description continued: square wood posts; interior brick chimneys w/ imbricated shingles in gable end; jig-sawn corner brackets; hipped roof w/ intersecting gables. Outbuildings: frame garage & shed.	City/Rural ENNIS	UIM Ptloss_than_one	
imbricated shingles in gable end; jig-sawn corner brackets; hipped roof w/ intersecting gables. Outbuildings: frame garage & shed.	2. NameNear_House	Acreage	3016
imbricated shingles in gable end; jig-sawn corner brackets; hipped roof w/ intersecting gables. Outbuildings: frame garage & shed.	- Reception continued, course w	and posts, interior bruck shi	INDAVE W/
w/ intersecting gables. Outbuildings: frame garage & shed.			
			Ithhen 1001
	w/ intersecting gables, outbull(	лғыды: тташе дағаде « ылер.	
Significance continued: This structure was the home of Fred W. Neal, who was	Significance continued. This st	cucture was the base of Fred	W Nest who was
a conductor for the H. & T. C. Railroad and remained in the family until			
a conductor for the H. & T. C. Kalirbad and remained in the family until 1975.		siiruau ang remaineu in the 1	amily until

## **National Register of Historic Places Inventory**—Nomination Form

For NPS use only

received

date entered

TEXAS HISTORIC SITES INVENTORY FORM TEXAS HISTORICAL COMMISSION (rev.8-82)         County_ELLIS       ELL       5. USGS Quad No. 3296-242       Sile No. 797         ClyRara       ENNIS       ELL       DTM Sector 722-3579       Sile No. 797         Name       6. Date:       Factual       Est. 1905         Address       807 N. PRESION       7. ArchitecVBuilder       Unknown         Owner       James and Linda NcGee       8. StyleType       modified L-plan         Address       807 N. PRESION       7. ArchitecVBuilder       Unknown         Owner       James and Linda NcGee       8. StyleType       modified L-plan         BlockLot       D15/Div. 17-1/80x200 FT TR of C       Present Use       residential         Description       Dne-story frame dwelling: w/ weatherboard siding: hip roof       w/ gables w/ composition shingles; wood sash, double-hung windows w/ 1/1         11ghts:       single-door primary entrance:       five-bay porch w/hip roof wraps around       S. & E. elev. w/ square wood posts; primary entrance set at angle; porch was around and bias of 45 degree angle to the street, the primary entry at the intersection of         Relationship to Site:       Moved       Date       or Original Site       Ydescription aresidential area         Bibliography       15. Informant	Continuation sheet	Item number all	Page 43
County_ELLIS       ELL EN       5. USGS Quad No. 3296-242       Site No. 797         CityRual_ENNIS       UTM Sector 722-3579       UTM Sector 722-3579       Site No. 797         Address_B07 N_PRESTON       7. Architect/Builder Unknown       Est. 1905         Address_807 N_Preston       9. Original Use residential       Contractor         Block/Lot_DIS/Div.17-1/80x200_FT TR_0fC       0. Original Use residential       Description One-storv frame dwelling; w/ weatherboard siding; hip roof         w/ gables w/ composition shingles; wood sash, double-hung windows w/ 1/1       Lights; single-door primary entrance; five-bay porch w/hip roof waps around       S. % E. elev. w/ square wood posts; primary entrance set at angle; porch has         Present Condition_good       9000       Significance ARCHITECTURE; This house illustrates an unusual local variation of a         modified L-plan house, the region's most prevelant pian type. Flaced on a       bias of 45 degree angle to the street, the primary entry at the intersection of         Bibliography       15. Informant       Silleoraphy         TAX RDLL, CITY DIRECTDRY, SANBORN MM6, Recorder Hardy-Heck-Moore Date July 19       DesignATIONS         PHOTO DATA       B&W 4x5s       Sildes_5         Sillography       15. Informant       62 11         TAX RDLL, CITY DIRECTDRY, SANBORN MM6, Recorder Hardy-Heck-Moore Date July 19       DesignATIONS         PHOTO DATA       B&W 4x5s <td></td> <td></td> <td></td>			
CityRural_ENNIS       EN       UTM Sector 722-3579         Name       6. Date: Factual       Est. 1905         Address       B07 N PRESTON       6. Date: Factual       Est. 1905         Address       B07 N. Freston       9. Original Use       residential         BlockLot       DTS/Div. 17-1/80x200 FT TR of C Present Use       residential       0.         BlockLot       DTS/Div. 17-1/80x200 FT TR of C Present Use       residential       0.         BlockLot       DTS/Div. 17-1/80x200 FT TR of C Present Use       residential       0.         BlockLot       DTS/Div. 17-1/80x200 FT TR of C Present Use       residential       0.         BlockLot       DTS/Div. 17-1/80x200 FT TR of C Present Use       residential       0.         Description       One-story frame dwelling: W/ weatherboard siding: hip roof       w// apps around         S. & E. elev. w/ square wood posts: primary entrance set at angle: porch has       present Condition good       some most if ide L-plan house, the region's most prevelant pian type. Placed on a			
Name	County ELLIS	ELL 5. USGS Quad No. 3296-242	Site No. 797
Address       B07 N PRESION       7. Architect/Builder       Unknown         Owner       James and Linda NcGee       8. Style/Type       modified L-plan         Address       807 N. Freston       9. Original Use       residential         Block/Lot       DIS/Div. 17-1/B0x200 FT TR of       Present Use       residential         Block/Lot       DIS/Div. 17-1/B0x200 FT TR of       Present Use       residential         Block/Lot       DIS/Div. 17-1/B0x200 FT TR of       Present Use       residential         Block/Lot       DIS/Div. 17-1/B0x200 FT TR of       Present Use       residential         Block/Lot       DIS/Div. 17-1/B0x200 FT TR of       Present Use       residential         Block/Lot       DIS/Div. 17-1/B0x200 FT TR of       Present Use       residential         Block/Lot       DIS/Div. 17-1/B0x200 FT TR of       Present Use       residential         Block/Lot       Oncommet       Weatherboard siding in prof       Modified         Wg ables       W/ composition shingles; wood sash, double-hung windows W 1/1       Indow       Indow         Significance       #RECHITECTUKE:       This house illustrates an unusual local variation of a       modified L-plan house, the region's most prevelant plan type. Placed on a         bias of 45 degree angle to the street, the primery entry at the intersection of	City/Rural_ENNIS	EN UTM Sector 722-3579	
Owner       James and Linda NGGee       8.Style/Typemodified L-plan         Address       807 N. Freston       9.Original Useresidential         Block/Lot       0TS/Div. 17-1/80x200 FT TR of C       Present Useresidential         Description       Dene-storv frame dwelling; w/ weatherboard siding; hip roof         w/ gables w/ composition shingles; wood sash, double-hung windows w/ 1/1         lights; single-door primary entrance; five-bay porch w/hip roof wraps around         S. & E. elev. w/ square wood posts; primary entrance set at angle; porch has         PresentCondition       900d         Significance       ARCHITECTURE: This house illustrates an unusual local variation of amodified L-plan house, the region's most prevelant pian type. Placed on abias of 45 degree angle to the street, the primary entry at the intersection of         Relationship to Site:       Moved Dateor Original Site Mover       In a residential areaor Original Site Mover         Dateor Original Site       Motescribe)       In a residential area	.Name	6. Date: Factual	Est. <u>1905</u>
Owner       James and Linda McGee       8. Style/Type       modified L-plan         Address       807 N. Preston       9. Original Use       residential         Block/Lot       DTS/Div. 17-1/80x200 FT TR of C       Present Use       residential         Description       One-storv frame dwelling; w/ weatherboard siding; hip roof       modified L-plan         // gables w/ composition shingles; wood sash, double-hung windows w/ 1/1       indities; single-door primary entrance; five-bay porch w/hip roof wraps around         S. & E. elev. w/ square wood posts; primary entrance set at angle; porch has         Present Condition       good         Significance       ARCHITECTURE: This house illustrates an unusual local variation of a modified L-plan house, the region's most prevelant plan type. Placed on a bias of 45 degree angle to the street, the primary entry at the intersection of         Relationship to Site:       Moved       Date       or Original Site       Medescribe) in a residential area northwest of the CBD.         Bibliography       15. Informant	Address <u>B07 N PRESTON</u>	7. Architect/Builder Unknown	
Address_807 N. Freston       9. Original Use       residential         Block/Lot       DTS/Div. 17-1/80:200 FT TR of C       Present Use       residential         Block/Lot       One-storv frame dwelling; w/ weatherboard siding; hip roof       w/ qables w/ composition shingles; wood sash, double-hung windows w/ 1/1         lights; single-door primary entrance; five-bay porch w/hip roof wraps around       S. & E. elev. w/ square wood posts; primary entrance set at angle; porch has         Present Condition       good         Significance       AftCHTIECTUKE: This house illustrates an unusual local variation of a modified L-plan house, the region's most prevelant plan type. Flaced on a bias of 45 degree angle to the street, the primary entry at the intersection of         Relationship to Site:       Moved       Date       or Original Site %describe) in a residential area northwest of the CBD.         Bibliography		Contractor	
Block/Lot       DTS/Div. 17-1/80x200 FT TR of C       Present Use       residential         Description       One-storv frame dwelling; w/ weatherboard siding; hip roof         w/ gables w/ composition shingles; wood sash, double-hung windows w/ 1/1         lights; single-door primary entrance; five-bay porch w/hip roof wraps around         S. & E. elev. w/ square wood posts; primary entrance set at angle; porch has         Present Condition       QCO         Significance       ARCHITECTURE: This house illustrates an unusual local variation of a         modified L-plan house, the region's most prevelant plan type.       Flaced on a	Owner James and Linda McGee	8. Style/Type modified L-plan	
Description One-story frame dwelling; w/ weatherboard siding; hip roof w/ gables w/ composition shingles; wood sash, double-hung windows w/ 1/1 lights; single-door primary entrance; five-bay porch w/hip roof wraps around S. & E. elev. w/ square wood posts; primary entrance set at angle; porch has Present Condition	Address 807 N. Preston	9. Original Use <u>residential</u>	
w/ gables w/ composition shingles; wood sash, double-hung windows w/ 1/1         lights; single-door primary entrance; five-bay porch w/hip roof wraps around         S. & E. elev. w/ square wood posts; primary entrance set at angle; porch has         Present ConditionOod         SignificanceARCHITECTURE: This house illustrates an unusual local variation of a			- [
lights; single-door primary entrance; five-bay porch w/hip roof wraps around         S. & E. elev. w/ square wood posts; primary entrance set at angle; porch has         Present Condition			
S. & E. elev. W/ square wood posts; primary entrance set at angle; porch has         Present Condition       9000         Significance       ARCHITECTURE: This house illustrates an unusual local variation of a modified L-plan house, the region's most prevelant plan type. Placed on a bias of 45 degree angle to the street, the primary entry at the intersection of         Relationship to Site:       Moved       Date       or Original Site       #describe)       in a residential area northwest of the CBD.         Bibliography       15. Informant			
Present Condition       good         Significance       ARCHITECTURE:       This house illustrates an unusual local variation of a modified L-plan house, the region's most prevelant plan type. Placed on a bias of 45 degree angle to the street, the primary entry at the intersection of         Relationship to Site:       Moved       Date      or Original Site       in a residential area northwest of the CBD.         Bibliography      15. Informant			
Significance       ARCHITECTURE:       This house illustrates an unusual local variation of a modified L-plan house, the region's most prevelant plan type.       Placed on a		s posts; primary entrance set at an	gie, porch nas
	Significance ARCHITECTURE: This	house illustrates an unusual local	variation of a
Relationship to Site:       Moved       Date			
northwest of the CBD.         Bibliography       15. Informant         TAX RDLL, CITY DIRECTORY, SANBORN MA® Recorder       Hardy-Heck-Moore       Date       July 19         DESIGNATIONS       PHOTO DATA         IS No.       Old THC Code       B&W 4×5s       Slides       5         IS No.       Old THC Code       B&W 4×5s       Slides       5         Individual       Historic District       35mm Negs       YEAR DRWR ROLL FRME       ROLL FRME       to       62       14         Thematic       Multiple-Resource       NR File Name       Ko.       2       of       62       14       10       62       14       10       62       14       10       62       11       10       62       11       10       62       11       10       62       11       10       62       11       10       62       11       10       62       11       10       62       11       10       62       11       10       62       11       10       62       11       10       62       11       10       62       11       10       10       10       10       10       10       10       10       10       11       10			
Bibliography			
TAX ROLL, CITY DIRECTORY, SANBORN MAR Recorder       Hardy-Heck-Moore       Date       July 19         DESIGNATIONS       PHOTO DATA         IS No.       Old THC Code       B&W 4x5s       Slides       5         IN Individual       Historic District       B&W 4x5s       Slides       5         Individual       Historic District       B&W 4x5s       Slides       5         NR File Name       Multiple-Resource       B       34       to       62       14         or       CONTINUATION PAGE       No.       2       of       -         County       ELLIS       CONTINUATION PAGE       No.       2       of         County       ELLIS       SUSGS Quad No.       3296-242       Site No.       797         Otty/Rural       ENNIS       UTM Pt.       14/722600/3579580       Site No.       797         Name       Acreage       less than one acre       Acreage       less than one acre       1         Description       continued:       been screened;       carved tympanum at center bay gable;       frame		15 Informant	
DESIGNATIONS       PHOTO DATA         IS No.       Old THC Code       B&W 4×5s       Slides       5         IS No.       Individual       HABS       (no.)       TEX       35mm Negs       YEAR       DRWR       ROLL       FRME       ROLL       FRME       ROLL       FRME       ROLL       FRME       0       62       1       1       10       62       1       1       10       62       1       1       10       62       1       1       10       62       1       1       10       62       1       1       10       62       1       1       10       62       1       1       10       62       1       1       10       62       1       10       62       1       10       62       1       10       62       1       10       62       1       10       62       1       10       62       1       10       62       1       10       62       1       10       62       1       10       62       1       10       10       10       10       10       10       10       10       10       10       10       10       10       10       10	TAX ROLL, CITY DIRECTORY, SA	ANBORN MAR Becorder Hardy-Heck-Moor	e Date July 19
IS NoOld THC Code B&W 4×5s Slides _5 35mm Negs 35mm Negs YEAR DRWR ROLL FRME to to to 62 14 to 62			
RTHL       HABS (no.) TEX       35mm Negs       ROLL FRME       ROLL FRME         Individual       Historic District       YEAR       DRWR       ROLL FRME       ROLL FRME         NR File Name       Multiple-Resource       8       34       to       62       14         or       CONTINUATION PAGE       No2 of _       10       62       1         TEXAS HISTORIC SITES INVENTORY FORM       TEXAS HISTORIC SITES INVENTORY FORM       No2 of _       0         County       ELLIS       ELL       5. USGS Quad No. 3296-242       Site No797         City/Rural       ENNIS       EN       Acreage       1ess than one acre         Description continued: been screened; carved tympanum at center bay gable;       imbricated gable ends; E. elev. gable has sunburst motif; outbuildings: frame			
Individual       Individual <td></td> <td></td> <td>_ Slides5</td>			_ Slides5
Image: State of the second			
Imminute       Imminut       Imminut       Imminut       Im			
r to to to to to to			
CONTINUATION PAGE         No2 of _         TEXAS HISTORIC SITES INVENTORY FORM TEXAS HISTORICAL COMMISSION (rev.8-82)         County ELLIS         County Ellistic		62 1	
TEXAS HISTORIC SITES INVENTORY FORM TEXAS HISTORICAL COMMISSION (rev.8-82)         County       ELL       5. USGS Quad No.       3296-242       Site No.       797         City/Rural       ENNIS       EN       UTM Pt.       14/722600/3579580       Acreage       less than one acre         Name       Description continued: been screened; carved tympanum at center bay gable; imbricated gable ends; E. elev. gable has sunburst motif; outbuildings: frame	r		10
TEXAS HISTORIC SITES INVENTORY FORM TEXAS HISTORICAL COMMISSION (rev.8-82)         County       ELL       5. USGS Quad No.       3296-242       Site No.       797         City/Rural       ENNIS       EN       UTM Pt.       14/722600/3579580       Acreage       less than one acre         Name       Description continued: been screened; carved tympanum at center bay gable; imbricated gable ends; E. elev. gable has sunburst motif; outbuildings: frame	CONT		No. 2 of
County       ELL       5. USGS Quad No.       3296-242       Site No.       797         City/Rural       EN       EN       UTM Pt.       14/722600/3579580       Site No.       797         Name       Acreage       less than one acre       Acreage       less than one acre       Site No.       797         Description continued:       been screened;       carved tympanum at center bay gable;       imbricated gable ends;       E. elev.       gable has sunburst motif;       outbuildings:       frame	CONT	INDATION PAGE	NO. <u>2</u> 01 _
City/Rural_ENNISEN_UTM Pt. <u>14/722600/3579580</u> NameAcreage <u>less than one acre</u> Description continued: been screened; carved tympanum at center bay gable; imbricated gable ends; E. elev. gable has sunburst motif; outbuildings: frame	TEXAS HISTORIC SITES INVE	NTORY FORM TEXAS HISTORICAL COMMISS	SION (rev.8-82)
City/Rural_ENNIS       EN       UTM Pt.       14/722600/3579580         Name       Acreage       less than one acre         Description continued: been screened; carved tympanum at center bay gable; imbricated gable ends; E. elev. gable has sunburst motif; outbuildings: frame		<b>5</b>	0% N 707
NameAcreage <u>less than one acre</u> Description continued: been screened; carved tympanum at center bay gable; imbricated gable ends; E. elev. gable has sunburst motif; outbuildings: frame			
Description continued: been screened; carved tympanum at center bay gable; imbricated gable ends; E. elev. gable has sunburst motif; outbuildings: frame	,		
imbricated gable ends; E. elev. gable has sunburst motif; outbuildings: frame	Name	Acreageess than one at	re
imbricated gable ends; E. elev. gable has sunburst motif; outbuildings: frame	Description continued: been	screened; carved tympanum at cente	r bay gable:
ya, aya,		res. dante uga adundiar morti; ndrn	arrorndor leams
	yal aye.		
Significance continued: two equally massed ells is marked by a decorative		orch. This was the home of Dr. W.	

physician and surgeon, who maintained his office at the Moore Building on N. Main Street.

## **National Register of Historic Places** Inventory-Nomination Form

OMB NO: 1024-0018 Expires 10-31-87

For NPS use only

received

date entered

Continuation sheet	Item number all	Page 44
TEXAS HISTORIC SITES INVENTORY	FORM - TEXAS HISTORICAL COMMISS	SION (rev.8-82)
1. CountyELLIS		
City/Rural_ENNISEN	UTM Sector 722-3579	One No
2 Name	6. Date: Factual	Est. 1920
2. Name Address810_N_PRESTON	7, Architect/Builder Unknown	
	Contractor	
3.Owner Steven Thomas Davis Address B10 N. Preston, Ennis TX 7511	8. Style/Type Bungalow	
Address 810 N. Preston, Ennis TX 7511	9 9 Original Use <u>residential</u>	
4.Block/Lot OTS/Div. 16-4/Lot CC 10.Description _ One-story frame dwelling w/	Present Useresidential	
10.Description <u>One-story</u> frame dwelling w/	bungalow plan; wood-shingle	sheathing and
splayed base w/ 117 siding; gable	roof w/ composition shingles	exposed rafter
ends and timber brackets; wood-sa	sh, double-hung windows w/ 1/	<u>l lights; single-</u>
door primary entrance; one-bay po	rch w/ gable root on W. elev.	; brick piers and
11. Present Condition		
12. SignificanceARCHITECTURE: This is on	e of the most finely crafted	and executed
local examples of a bungalow. Th		
multiple-roof planes, cantilevere	d window bays and porch urns	are composed in
13. Relationship to Site: Moved Date	or Original Site *(describe)	residential area
northwest of the CBD.		
14.Bibliography <u>Tax Rolls, Sanborn Maps,</u> <u>City Directories</u>	15. Informant	E Data July 1985
	16. Recorder	Date Date
DESIGNATIONS	PHOTO	DATA
NRIS NoOld THC Code	REM AVE	
□ RTHL □ HABS (no.) TEX	35mm Negs	
VR: Individual Historic District	YEAR DRWR ROLL FRI	ME ROLL FRME
Thematic		25A to
NR File Name	64 2	24 to 64 26
other		to
CONTINUATIO	ON PAGE	No. <u>2</u> of
TEXAS HISTORIC SITES INVENTORY	FORM-TEXAS HISTORICAL COMMIS	SION (rev.8-82)
	_	
1, County ELLIS ELL		Site No827
City/Rural ENNIS EN	UTM Pt. 14/722640/357954	
2. Name	Acreageless than one ac	ire
Description continued: and stoop	; exterior brick chimney.	
	verel Evennlev frekinn	

Significance continued: a prototypical bungalow fashion.

# United States Department of the Interior<br/>National Park ServiceFor NPS use onlyNational Register of Historic Places<br/>Inventory—Nomination Formreceived<br/>date entered

Ennis Commercial Continuation sheet Historic District Item number all Page 47

#### ENNIS COMMERCIAL HISTORIC DISTRICT

LOCATION	The area inclu	ded within Knox, N. Main E., Ennis Avenue,		
	S. Main W., Crockett, Brown and McKinney streets			
CLASSIFICATION	Category:	Historic District		
	Ownership:	Private and Public		
	Status:	Occupied, Unoccupied and Work in Progress		
	Accessible:	N/A		
	Present Use:	Commercial, Governmental, Vacant		
OWNER	See attached I	NVENTORY OF PROPERTIES AND OWNERS		
LOCATION OF LEGAL I	DESCRIPTION: E1	lis County Courthouse, Waxahachie, Texas		
REPRESENTATION IN H	EXISTING SURVEYS			
Texas Historic Sites Inventory - State				
Texas Historical Commission - 1985				
Austin, Texas				
DESCRIPTION	Condition: Go	od		
	Alterations:	Unaltered/Altered		
	Original Site:	Yes, for each site		
	Physical Descr	iption: see attached DESCRIPTION narrative		
SIGNIFICANCE	Period: 1800-1	899; 1900–1935		
	Areas of Signi	ficance: Architecture, Commerce		
	Specific Dates	: see attached INVENTORY OF PROPERTIES		
	AND OWNER	S		

## National Register of Historic Places Inventory—Nomination Form

For NPS use only received date entered

Ennis Commercial Continuation sheet Historic District Item number all Page 48

Builder/Architect: See attached INVENTORY OF PROPERTIES

Statement of Significance: see attached SIGNIFICANCE narrative

GEOGRAPHICAL DATA Acreage: approximately 13 acres

UTM References: A. 14/723200/3579160

- B. 14/723460/3579320
- C. 14/723560/3579140
- D. 14/723580/3578920

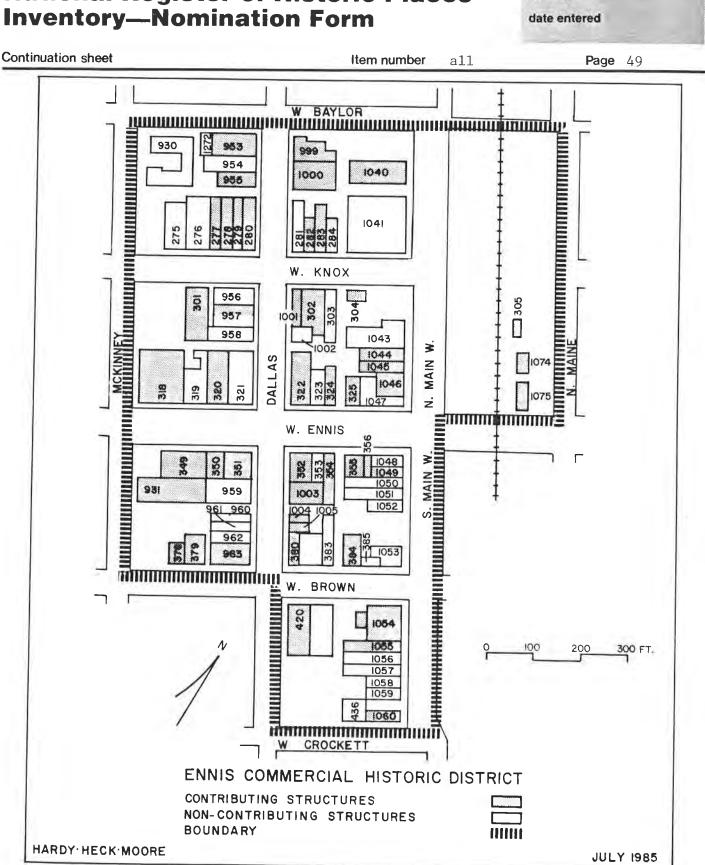
E. 14/723420/3578820

## **National Register of Historic Places Inventory**—Nomination Form

OMB NO. 1024-0018 Expires 10-31-87

For NPS use only

received



## **National Register of Historic Places Inventory—Nomination Form**

Ennis Commercial Continuation sheet Historic District Item number all

#### ENNIS COMMERCIAL HISTORIC DISTRICT

#### INVENTORY OF PROPERTIES AND OWNERS

Unless otherwise noted, owners' addresses are in Ennis, Texas, 75119.

Address, Date	<u>Category*</u>	<u>Owner's Name and Address</u>	<u>Site</u> No.
104-06 W. Brown	Ν	Mrs. Joe Novy 1214 S. Paris	385
108-110 W. Brown 1930	С	W. L. Maroney c/o Mrs. J. Roy Glaspy 301 W. Denton	384
112 W. Brown 1925	N	Mrs. W. D. Jordan 909 Ralugh Rd. Glenview IL 60025	383
115 W. Brown 1915	С	City of Ennis c/o Steve Howerton PO Box 220	420
118 W. Brown 1925	С	Will Goldman 118 W. Brown	380
208-10 W. Brown 1930	С	Wesley F. Knize PO Box 428	379
212 W. Brown 1930	С	Wesley F. Knize PO Box 428	378
106-08 W. Crockett 1950	N	John P. Denny 709 N. Preston	436
112 N. Dallas 1900	N	Elvin W. Wright 112 N. Dallas	1002

\* C: contributing; see DEFINITION OF CATEGORIES

N: non-contributing; see DEFINITION OF CATEGORIES

OMB NO. 1024-0018 Expires 10-31-87

50

received date entered

Page

For NPS use only

Ennis Commercial

Continuation sheet Historic District

## **National Register of Historic Places Inventory**—Nomination Form

received

date entered

For NPS use only

 indetion choot hird cor ic	DISTITCE		Inde DT	
113 N. Dallas	N	Ennis State Bank PO Box 370	956	
114-18 N. Dallas 1920	С	Tim Burns, et ux. 116 N. Dallas	1001	
115-17 N. Dallas 1910	С	H. C. Rogers 601 N. Dallas	957	
119 N. Dallas	Ν	J. C. McCrary PO Box 3264	958	
208 N. Dallas 1915	С	Pollan Furniture Co. 210 N. Dallas	1000	
211 N. Dallas 1905	С	A.F.& A.M. Lodge #369 Route 1 Box 48-A	955	
212 N. Dallas 1925	С	Harvey L. Mitsche Route 5 Box 259-A	999	
213 N. Dallas 1915	N	United Publishing Co. PO Box 100	954	
215 N. Dallas 1910	С	Gladys L. Keever Est. c/o United Publishing Co. PO Box 100	953	
101-05 S. Dallas 1904	С	Johnny R. Cody c/o Jack Howell PO Box 493 Duncanville TX 75116	351	
106 S. Dallas 1910	С	Lawrence Burk c/o Irwin Shuckle 6307 Bandera Dallas TX 75225	1003	
109 S. Dallas 1905	N	Martin Zapletal 107 S. Dallas	959	

Item number all

Page 51

Ennis Commercial

# National Register of Historic Places Inventory—Nomination Form

For NPS use only

received

date entered

Continuation sheet Historic	District	Item number all	Page 52
110 S. Dallas 1920	С	unknown	1004
111 S. Dallas	N	Joe Kuchar 1307 Williamsburg	960
112 S. Dallas 1920	С	unknown	1005
113 S. Dallas	N	Sylvester G. Holy 113 S. Dallas	961
115 S. Dallas	Ν	Fred Bates Route 4	962
117-19 S. Dallas 1895	С	Wayne Gorman 1107 N. Preston	963
100 E. Ennis 1915	С	unknown	1075
105 W. Ennis 1895	С	Leroy Peyton PO Box 639	356
107-09 W. Ennis 1900	С	Bob Stone 2105 W. Baldridge	355
108 W. Ennis 1910	С	Billy Gillespie Route 2	325
110 W. Ennis 1883	С	Billy Miles Glaspy 606 W. Denton	324
111 W. Ennis 1900	С	Lawrence Burk c/o Irwin Shuckle 6307 Bandera Dallas TX 75225	354
112 W. Ennis 1920	N	Fannie Raphael Est. PO Box 232	323

OMB NO. 1024-0018 Expires 10-31-87

### **United States Department of the Interior National Park Service**

Ennis Commercial

# National Register of Historic Places Inventory—Nomination Form

received

date entered

Continuation sheet	Historic Dis		Item number all	Page 53
113 W. Er	nis	N	Lawrence Burk c/o Irwin Shuckle 6307 Bandera Dallas TX 75225	353
115 W. Er 1915	nis	С	Lawrence Burk c/o Irwin Shuckle 6307 Bandera Dallas TX 75225	352
116 W. Er 1917	nis	С	unknown Eusco.	322
200 W. En 1913	nis	N	Hesser Drug Co. 200 W. Ennis	321
204-06 W. 1912	Ennis	С	Allen & Rogers 107 N. Main	320
207 W. En 1900	nis	С	Wesley Knize PO Box 428	350
210 W. En	nis	N	Johnnie Hrabina Route 5 Box 29	319
213 W. En 1925	nis	С	Johnny R. Cody c/o Jack Howell PO Box 493 Duncanville TX 75116	349
218 W. En 1920	nis	С	Wesley Knize PO Box 428	318
110 W. Kn 1895	ox	С	Lloyd & Norman J. Pool 1205 Crestridge	284
111 W. Kn 1895	ox	N	Frank & Ann Feloman 111 W. Knox	303
112 W. Kno 1910	ох	С	Frankie Feloman 111 W. Knox	283
113-15 W. 1910	Knox		Stanley J. Liska 113-15 W. Knox	302

For NPS use only

## **United States Department of the Interior National Park Service**

Ennis Commercial

# **National Register of Historic Places Inventory**—Nomination Form

For NPS use only received

date entered

Continuation sheet Historic D:		Item number all	Page 54
Continuation sheet HISLOFIC D.	ISTLICT		rage j4
114 W. Knox 1900	С	Jack Poff PO Box 579	282
116 W. Knox 1910	N	Jack Poff PO Box 579	281
200 W. Knox 1900	С	George A. Young 3812 E. 37th Odessa TX 79762	280
202 W. Knox 1900	C	Don Young PO Box 756	279
204 W. Knox 1900	С	W. L. Maroney c/o Mrs. J. Roy Glaspy 301 W. Denton	278
206 W. Клох 1900	С	R. J. Bonner, Jr. et al. 206 W. Knox	277
208-10 W. Knox 1905	N	Donald R. Stout et ux. PO Box 597	276
211 W. Knox 1910	C	Interior Ideas 211 W. Knox	301
212 W. Knox 1920	N	Johnny R. Cody c/o Jack Howell PO Box 493 Duncanville TX 75116	275
100 b1k. N. Main E.	С	unknown	1074
100 blk. N. Main E.	С	unknown	305
101 N. Main W. 1910	N	Billy Gillespie Route 2	1047
103-05 N. Main W. 1905	С	Ronald E. Colvin et al. 400 N. Preston	1046
107 N. Main W.	С	James K. & Margaret Sue Curry c/o H. C. Rogers PO Box 189	1045

Ennis Commercial

# **National Register of Historic Places Inventory**—Nomination Form

For NPS use only

received

date entered

Continuation sheet	Historic		Item number all	Page 55
109 N. Mai	n W.	С	Ralph W. Denny 1701 Lexington	1044
111-13 N.	Main W.	N	Frank Novotny 803 Country Club Dr.	1043
201 N. Mai 1955	.n₩.	Ν	Wesley Honza and C. R. Holubar c/o Charles Holubar PO Box 171	1041
211 N. Mai 1910	n W.	N	Pollan Furniture Company 210 N. Dallas	1040
101 S. Mai	n W.	N	George R. Grimes 101 S. Main W.	1048
103 S. Mai	n W.	С	John R. Cody c/o Jack Howell & Co. PO Box 493 Duncanville TX 75116	1049
105 S. Mai	n W.	N	Sherwin Williams Co. 101 Prospect Ave. NW PO Box 6027 Cleveland OH 44101	1050
107 S. Mai	n W.	N	Jackie D. Henning, Sr. PO Box 454	1051
109 S. Mai	n W.	N	Lloyd C. Adams 610 N. Preston	1052
117-19 S. 1 1940	Main W.	N	John R. & Bob Walker 119 S. Main	1053
same			Don Johnson PO Box 1060	
201–05 S. 1 1930	Main W.	С	Johnny R. Cody c/o Jack Howell PO Box 493 Duncanville TX 75116	1054

OMB NO. 1024-0018 Expires 10-31-87

### **United States Department of the Interior National Park Service**

Ennis Commercial

# National Register of Historic Places Inventory—Nomination Form

For NPS use only

received

	Ennis Co	nmercial		
Continuation sheet	Historic	District	Item number all	Page 56
207 G N I		0		1055
207 S. Main	. W.	С	Johnny R. Cody c/o Jack Howell PO Box 493 Duncanville TX 75116	1055
209 S. Main	W.	N	Red & White Grocery c/o Wesley Parma 209 S. Main W.	1056
211 S. Main	. W.	Ν	Humbert Vazquez et ux. Route 5 Box 51 Waxahachie TX 75165	1057
213 S. Main	W.	Ν	Gordon P. Taylor 1407 Munn	1058
215 S. Main	W.	N	Marston E. White Route 3	1059
219 S. Main	W.	С	Charles J. & Agnes Honza 509 S. McKinney	1060
210 N. McKi 1947	nney	N	First Presbyterian Church c/o Rev. Tom Porter 210 N. McKinney	930
106 S. McKi	nney	C	Alan Wood Horner c/o Mrs. Marie G. Horner 337 Benson Rd. Uvalde TX 78801	931
vacant lot			J. T. Austin PO Box 158	
vacant lot			Mark Slayton PO Box 178	
vacant lot			Ables Building and Sheet Met PO Box 81	al Inc.
vacant lot			Interfirst Bank of Ennis PO Box 430	

date entered

NPS Form 10-900-a (3-82)

**United States Department of the Interior National Park Service** 

# **National Register of Historic Places Inventory**—Nomination Form

For NPS use only received date entered e 57

Continuation sheet Historic District	Item number all Pag			
vacant lot	W. Bruce McCrary and Bruce, Jr. PO Box 775			
vacant lot	B. of L. E. Lodge c/o Secretary Treasurer PO Box 88			
vacant lot	K. of P. Lodge c/o Hubert Rogers			

601 N. Dallas

Ennis Commercial

	Department of the In	terior		- NDC	
National Park S	Service			For NPS use only	
National	<b>Register of His</b>	storic Plac	es	received	1.000
Inventory	-Nomination	Form		date entered	
Continuation sheet	Ennis Commercial Historic District	Item number	a11	Page 58	

OMB NO. 1024-0018

10-31-87

#### ENNIS COMMERCIAL HISTORIC DISTRICT - DESCRIPTION

NPS Form 10-900-a

In surveying and plotting the new town site of Ennis, Houston and Texas Central Railroad civil engineer Theo Kosse provided a grid plan that was bisected by the tracks. Long, narrow lots of corresponding size on either side of the rail lines were set aside for commercial development. Kosse's original plan remains largely intact, and the town still is strongly oriented toward the rail tracks. Prior to 1875, mercantile activities were concentrated on the east side of the tracks, but following a fire in that year, the commercial district was rebuilt and remained on the west side. Subsequent building was almost entirely in brick, and the survival of brick streets further unifies the district.

The Ennis Commercial Historic District, encompassing most of current downtown Ennis, includes seven commercially developed city blocks and an area equivilent to two blocks that includes three railroad buildings along the Southern Pacific railroad tracks. Bounded on all sides by dissimiliar types of structures, new buildings, or severly altered historic buildings, the district includes one- to three-story brick commercial and public buildings which (with the exception of the railroad buildings) form fairly continuous street walls along West Knox, West Ennis, Dallas, and Main streets and the railroad tracks. New sidewalk surfacing of reddish brick pavers, similar in color to most district buildings, and recently installed late nineteenth-century-style street lighting complement the district's historic character.

Because of structural failure several buildings have been shorn of their upper story or corner tower and turrets, such as the Moore Building (N. R. Site No. 1047) and the Allen-Kendall Building (N. R. Site No. 320). Several others have been remodeled or covered by new metal or precast concrete panel facades. But the greatest number of late nineteenth- and early twentieth-century structures, including the 1896 Rowe Building (N. R. Site No. 963) and the onestory structure at 113-115 W. Knox (N. R. Site No. 302), have survived with little alteration. Few exhibit stylistic influence, but instead are simply rendered with stepped parapets, corbeled brick cornices, and metal canopies suspended over first-floor openings. Others, especially the work associated with best-known local designer Hix McCanless, such as the Knights of Pythias Building (N. R. Site No. 953) and the Rowe Building (N. R. Site No. 351), are more stylistically conscious. McCanless' commercial work is illustrated by nine structures (N. R. Site Nos. 320, 321, 322, 324, 351, 420, 953, 955, and 1047) in the district.

(3-62)	Expires 10-31-87
United States Department of the Interior National Park Service	For NPS use only
National Register of Historic Places Inventory—Nomination Form	received date entered
Ennis Commercial	
Continuation sheet Historic District Item number all	Page 59

NPS Form 10-900-a

OMB NO. 1024-0018

This nomination description is accompanied by an inventory of properties located within the Ennis Commercial Historic District. Site numbers were assigned during the survey and correspond to the survey base map and attached district map.

(3-82)				Expires 10-31-67
United States National Park	s Department of the le Service	nterior		For NPS use only
National	<b>Register of Hi</b>	storic Plac	es	received
	-Nomination			date entered
	Ennis Commercial			
Continuation sheet	Historic District	Item number	al1	Page 60

OMB NO. 1024-0018


#### ENNIS COMMERCIAL HISTORIC DISTRICT - SIGNIFICANCE

NPS Form 10-900-a

The Ennis Commercial Historic District contains a high concentration of commercial structures, most of which were built in the early twentieth century. These buildings document the city's physical appearance during a time when the area flourished in the wake of rail activity and increased cotton cultivation. Of the eighty-two structures within the district's boundary, fifty-three are classified as contributing, reflecting the historic character of the area. A total of twenty-nine are presently catagorized as noncontributing structures. (See Definition of Categories within this nomination).

During the 1860s and 1870s, the Houston & Texas Central Railroad founded a number of cities, including Ennis, from Houston north to Denison where the line linked to other railroads connecting the state to midwestern and eastern destinations. For more than seventy years the railroad and cotton industries acted as catalysts for demographic growth and economic prosperity in Ennis. The city was established as a rail station in 1871, but it was the relocation of the Houston & Texas Central northern division headquarters to Ennis in 1891 that brought about an era of prosperity and growth that has not been repeated. By the late nineteenth century large-scale cotton production also strengthened the local economy, and the city became a regional agricultural and commercial center. Attracted by the burgeoning market, entrepreneurs opened businesses to service the local market. Joseph Baldridge founded the city's first banking house, the Ennis National Bank (N. R. Site No. 324), in 1883. The Matthews brothers from McKinney expanded their business interests to include an Ennis branch of their department store that operated from the 1905 Rowe Building (N. R. Site No. 351). Fraternal organizations hired local architect Hix McCanless to design the Knights of Pythias Building (N. R. Site No. 953) and the Masonic Lodge (N. R. Site No. 955). A dense concentration of handsome brick structures is clearly evident in turn-of-the-century photographs. This district remains the primary commercial center, as no competing concentrations of businesses or malls have been constructed.

The eastern boundary was drawn to include three rail-related structures (N. R. Site Nos. 305, 1074 and 1075). The remaining boundaries define the city's historic business center. Modern commercial development has been confined largely to the area west of the historic district. The areas north and south of the district are residential. Light industry, commercial development, and less significant historic structures are found beyond the eastern boundary.



#### ENNIS COMMERCIAL HISTORIC DISTRICT - DEFINITION OF CATEGORIES

CONTRIBUTING: Contributing properties are those which add to the historic character of the district. These structures are at least fifty years old and retain most of their original architectural integrity and fabric. The majority of the structures in this category were constructed between 1890 and the late 1920s. Some of the city's commercial buildings have lost upper stories and architectural detail because of structural failure, but as in the case of the Moore Building (N. R. Site No. 1047), the original form and details are discernible and the structure was judged compatible. Commercial structures whose first-floor opening patterns had been changed, but which retained the original bay rhythm and basic organization, were also judged contributing.

NON-CONTRIBUTING: Non-contributing structures are those which detract from the historic character of the district and are regarded as intrusive, or incompatible with the scale, materials, and architectural styles that characterize the district. Some of the properties in this category are not fifty years old and have no architectural or historical significance. Others were constructed prior to 1935, but like the Jolesch Building (Site No. 1048), have been so severely altered that little original form or fabric remain. The structure at 107-109 W. Knox (Site No. 304) has been hidden behind a modern metal facade, although its original cornice is still in view.

NPS Form 10-900-a (3-82)		OMB NO. 1024-0016 Expires 10-31-87
United States Department of the International Park Service	erior	For NPS use only
<b>National Register of Hist</b>	toric Places	received
<b>Inventory</b> —Nomination F		date entered
Ennis Commercial		and the second
Continuation sheet Historic District	Item number all	Page 62

#### Verbal Boundary Description

Beginning at the southwest corner of E. Baylor and N. Main E., proceed south two blocks along N. Main E. until reaching the northwest corner of N. Main E. and E. Ennis; thence west along E. Ennis for one block until reaching the northwest corner of W. Ennis and N. Main W; thence south along S. Main W. for two blocks until reaching the northwest corner of S. Main W. and W. Crockett; thence west along W. Crockett for one block until reaching the northeast corner of W. Crockett and S. Dallas; thence north along S. Dallas for one block until reaching the northeast corner of S. Dallas and W. Brown; thence west along W. Brown for one block until reaching the northeast corner of W. Brown and S. McKinney; thence north along S. & N. McKinney for three blocks until reaching the southeast corner of N. McKinney and W. Baylor; thence east along W. & E. Baylor for three blocks until reaching point of beginning.

# National Register of Historic Places Inventory—Nomination Form

For NPS use only received

date entered

Continuation sheet

Item number 9

Page 1

Bibliography

- Bennett, Frank; Burke, R. T. Avon; Lounsbury, Clarence. <u>Soil Survey of Ellis</u> <u>County Texas</u>. Washington: Government Printing Office, 1911.
- Boehm, Richard G. <u>Exporting Cotton in Texas</u>. Austin: Bureau of Business Research, Graduate School of Business, University of Texas, 1975.

Bohemian. Worlds Fair Edition. "Texas Midland Railroad." (1907): 139-141.

Bohemian. "Past and Present of Texas." Vol. 3, No. 4 (1901): 94-102.

Carleton, S. M. publ. <u>Ellis County Illustrated Annual and "Saturday Review"</u> Yearbook for 1881. Ennis: 1880.

Census Records. 1880, 1890, 1900, 1910, 1920.

- Coward Directory Company. Ennis, Texas City Directory. Marshall, Texas. 1925-1926.
- Ellis County Geneological Society, ed. <u>Ellis County, Texas Naturalization</u> <u>Records.</u> Waxahachie, Texas: 1980.
- Ellis County History Workshop. <u>History of Ellis County, Texas</u>. Ennis Chamber of Commerce: 1972.
- Ellis County, Texas, Department of Education. Educational Directory. 1925.

Ellis, Louis Tuffly. <u>The Cotton Compress Industry: A History</u>. Dallas: Southwestern Compress and Warehouse Association, 1962.

Ennis Daily News, Vol. 43, No. 66, 13 July 1936.

Glaspy, Sugar. Texas Historical Commission's Registered Texas Historic landmark application for Ennis City Hall, 1984.

Library Friends. Art Souvenir, Ennis, Texas, 1907. Ennis: 1984.

Lorentz, Upton. "Early Railroading in Texas." Frontier Times, October 1935, pp. 81-84.

OMB NO: 1024-0018 Expires 10-31-87

## National Register of Historic Places Inventory—Nomination Form

For NPS use only received date entered

Continuation sheet	Item number	9	Page 2

Lowman, Berta. "Cotton Industry in Texas During the Reconstruction Period." Master's thesis, University of Texas at Austin, 1927.

Mechanic's Liens. Ellis County Courthouse, Waxahachie, Texas.

- Memorial and Biographical History of Ellis County, Texas. Chicago: Lewis Publishing Company, 1892; rpt., Fort Worth: Historical Publishers, 1972.
- Reed, S. G. <u>A History of the Texas Railroads</u>. Houston: St. Clair Publishing Company, 1941; rpt., New York: Arno Press, 1981.

Sanborn Map Co. maps. 1884, 1885, 1890, 1896, 1901, 1920, 1927.

Southwestern Bell Telephone Company. <u>1931 Ennis Directory</u>.

Southwestern Telegraph and Telephone Company. 1908 Ennis Directory.

Stasney, Mollie Emma. "The Czechs in Texas." Master's thesis, University of Texas at Austin, 1938.

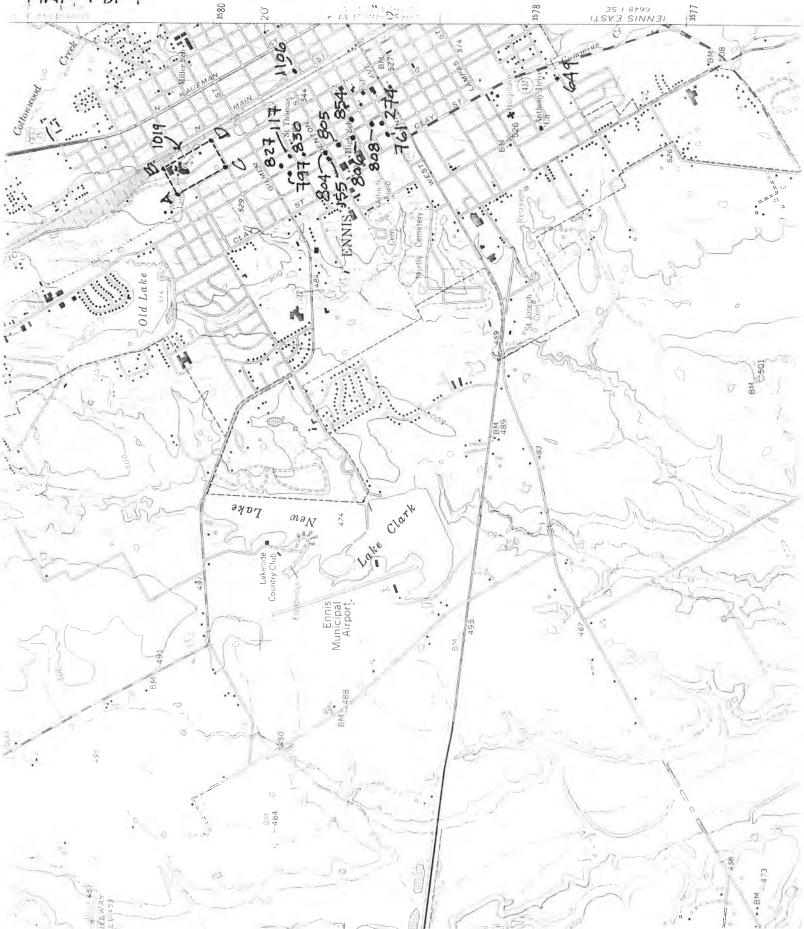
Tax Records. Ellis County Courthouse, Waxahachie, Texas.

Texas Telephone Company. 1921 Ennis Directory.

Valek, Wesley. "Czech-Moravian Pioneers of Ellis County, Texas: 1873-1917." <u>Panhandle-Plains Historical Review</u> (1983): 49-63.

9

ENNIS, ELLIS CO., TEXAS UTM REFERENCES: REFER TO CONTINUATION SHEETS MAP, 1 of 4



THE HISTORIC RESOURCES of ENNIS, TEXAS

ENNIS, ELLIS CO., TE. AS UTM REFERENCES: REFER TO CONTINUATION SHEETS MAP 2 of 4

